


Cambridge Waste Water Treatment Plant Relocation Project Anglian Water Services Limited

# Guide to the Application

Application Document Reference: 1.3 PINS Project Reference: WW010003

APFP Regulation No. 5(2)q





# **Application Status**

Original date of application submission	31 <sup>st</sup> of January 2023
Date of acceptance by the examining authority	24 <sup>th</sup> of May 2023

# **Document Control**

Document title	Guide to the Application
Version No.	03
<b>Date Approved</b>	28.01.23
Date 1st Issued	30.01.23

# **Version History**

Version	Date	Author	Description of change	
01	30.01.23	-	DCO Submission	
02	28.03.23	-	Document has been updated to include additional application documents and	
			make it clear where documents are to be submitted post submission.	
03	18.09.23	-	Master document list updated to reflect changes to version histories	



# **Contents**

1.1 Purpose of this Document	1	Inti	oduction	1
1.3 Introduction to the relocation project		1.1	Purpose of this Document	1
1.4 The relocation site		1.2	Anglian Water Services Limited	1
1.5 Purpose of the Proposed Development		1.3	Introduction to the relocation project	1
1.6 Outline description of the Proposed Development  1.7 Environmental mitigation  1.8 Additional project benefits  2 Application documents  2.1 Summary of our DCO Application  2.2 DCO Application Structure  2.3 Document numbering  2.4 Application documents  3 Master Document List and Revision History  1  Figures  Figure 1.1: Scope of the draft DCO and the future demolition and redevelopment of the site at Cowley Road  Figure 2.1: Example of document numbering		1.4	The relocation site	2
1.7 Environmental mitigation  1.8 Additional project benefits  2 Application documents  2.1 Summary of our DCO Application  2.2 DCO Application Structure  2.3 Document numbering  2.4 Application documents  3 Master Document List and Revision History  1  Figures  Figure 1.1: Scope of the draft DCO and the future demolition and redevelopment of the site at Cowley Road  Figure 2.1: Example of document numbering		1.5	Purpose of the Proposed Development	2
1.8 Additional project benefits		1.6	Outline description of the Proposed Development	3
2.1 Summary of our DCO Application		1.7	Environmental mitigation	6
2.1 Summary of our DCO Application		1.8	Additional project benefits	6
2.2 DCO Application Structure	2	Арі	olication documents	7
2.3 Document numbering		2.1	Summary of our DCO Application	7
2.4 Application documents		2.2	DCO Application Structure	8
Master Document List and Revision History		2.3	Document numbering	9
Figures  Figure 1.1: Scope of the draft DCO and the future demolition and redevelopment of the site at  Cowley Road  Figure 2.1: Example of document numbering		2.4	Application documents	9
Figure 1.1: Scope of the draft DCO and the future demolition and redevelopment of the site at  Cowley Road	3	Ma	ster Document List and Revision History	. 17
Figure 1.1: Scope of the draft DCO and the future demolition and redevelopment of the site at  Cowley Road				
Cowley Road	F	igure	es e	
Figure 2.1: Example of document numbering		_	·	
		•		
			1: Example of document numbering	



# 1 Introduction

# 1.1 Purpose of this Document

- 1.1.1 This document provides a guide to Anglian Water Services Limited Cambridge Waste Water Treatment Plant Relocation Project Development Consent Order (DCO) application. The purpose of this document is to initially provide a user-friendly navigational guide to the application at the point of the applications submission.
- 1.1.2 Following acceptance by the Examining Authority this document will become a live document that tracks the revision, creation and resubmission of documentation during the examination period.

# 1.2 Anglian Water Services Limited

- 1.2.1 Anglian Water Services Limited (the 'Applicant') is the largest regulated water and water recycling company in England and Wales by geographic area, supplying water and water recycling services to almost seven million people in the East of England and Hartlepool.
- 1.2.2 The Applicant is committed to bringing environmental and social prosperity to the region they serve, through their commitment to Love Every Drop. As a purpose-led business, The Applicant seeks to contribute to the environmental and social wellbeing of the communities within which they operate. As one of the largest energy users in the East of England, they are also committed to reaching net zero carbon emissions by 2030.

# 1.3 Introduction to the relocation project

- 1.3.1 Anglian Water's Cambridge Waste Water Treatment Plant Relocation project (CWWTPRP) ("the Proposed Development") is funded by Homes England, the Government's housing accelerator which seeks to improve neighbourhoods and grow communities by releasing land for development.
- 1.3.2 The Proposed Development involves the relocation of the existing Cambridge Waste Water Treatment Plant (WWTP) currently operating at Cowley Road, Cambridge, to a new site between Horningsea, Fen Ditton and Stow cum Quy, adjacent to the A14 in Cambridgeshire.
- 1.3.3 The relocation would make the site of the existing WWTP available to form part of the development of a new low-carbon city district, known as North East Cambridge. The site at Cowley Road, is Cambridge's last major brownfield site, and the wider North East Cambridge district proposals envisage creating around 8,350 homes and 15,000 jobs over the next 20 years.
- 1.3.4 North East Cambridge is a highly sustainable location for housing. In addition to the Homes England funding, the area has benefitted from Transport Infrastructure Fund (TIF) funding for Park & Ride, the completion of Cambridge Guided Bus public transport infrastructure, the delivery of the Cambridge North rail station and the Chisholm Trail.



- 1.3.5 North East Cambridge is one of three key strategic sites which will form "central building blocks of any future strategy for development" in the proposed Greater Cambridge Local Plan being jointly prepared by Cambridge City Council and South Cambridgeshire District Council that will be subject to public consultation in Autumn 2023. The North East Cambridge Area Action Plan (AAP), currently in "Proposed Submission" form, will be the planning policy framework which ultimately guides the development of North East Cambridge city district.
- 1.3.6 The importance of the Proposed Development, both regionally and nationally, was recognised by the Secretary of State for Environment, Food and Rural Affairs (DEFRA) in January 2021, who directed that the Proposed Development is nationally significant and is to be treated as a development for which a Development Consent Order (DCO) is required (see Appendix 1-3 of the Planning Statement, App Doc Ref 7.5).
- 1.3.7 The policy context of the Proposed Development is described in more detail in the Planning Statement (Application Document Reference 7.5)

#### 1.4 The relocation site

- 1.4.1 The relocation site was selected following comprehensive study and public consultation. The site selection process and consideration of alternatives is described in more detail in Chapter 3: Alternatives of the Environmental Statement (App Doc Ref 5.2.3).
- 1.4.2 The current environmental conditions at the existing Cambridge WWTP site and at the relocation site are described in Chapter 2: Project Description of the Environmental Statement (App Doc Ref 5.2.2). The site is located to the north-east of Cambridge and 2km to the east of the existing Cambridge WWTP, as shown on the Works Plans (App Doc Ref 4.3.1). It is situated on arable farmland immediately north of the A14 and east of the B1047 Horningsea Road in the green belt between the villages of Horningsea to the north, Stow cum Quy to the east and Fen Ditton to the south west. Two overhead lines of pylons cross the northern and eastern edges of the main development site and come together with a third line at the north eastern corner of the site. The topography is fairly flat with an approximately 4m fall across the site south west to north east.

# 1.5 Purpose of the Proposed Development

- 1.5.1 The Proposed Development for which the DCO is being sought will deliver all the functions of the existing Cambridge WWTP at Cowley Road, treating all waste water from the Cambridge catchment and wet sludge from the wider region.
- 1.5.2 In addition, it will have an increased capacity, being intended to treat the waste water from the Waterbeach catchment and anticipated housing growth in the combined Cambridge and Waterbeach catchment area.
- 1.5.3 The infrastructure provided as part of the main works will have a design life to at least 2090, and the supporting infrastructure (i.e. the transfer tunnel, pipelines and outfall) will have a designed capacity sufficient to meet population growth



projections plus an allowance for climate change into the 2080s. Furthermore, there is capability for expansion in space that has been provided within the earth bank and by modification, enhancement and optimisation of the design to accommodate anticipated flows into the early 2100s.`

# 1.6 Outline description of the Proposed Development

- 1.6.1 The DCO application is seeking approval for the following main elements of the Proposed Development:
  - an integrated waste water and sludge treatment plant.
  - a shaft to intercept waste water at the existing Cambridge WWTP on Cowley Road and a tunnel/ pipeline to transfer it to the proposed WWTP and terminal pumping station. Temporary intermediate shafts to launch and recover the micro-tunnel boring machine.
  - a gravity pipeline transferring treated waste water from the proposed WWTP to a discharge point on the River Cam and a pipeline for storm water overflows.
  - a twin pipeline transferring waste water from Waterbeach to the existing Cambridge WWTP, with the option of a connection direct in to the proposed WWTP when the existing works is decommissioned.
  - on-site buildings, including a Gateway Building with incorporated Discovery Centre, substation building, workshop, vehicle parking including electrical vehicle charging points, fencing and lighting.
  - environmental mitigation and enhancements including substantial biodiversity net gain, improved habitats for wildlife, extensive landscaping, a landscaped earth bank enclosing the proposed WWTP, climate resilient drainage system and improved recreational access and connectivity.
  - renewable energy generation via anaerobic digestion which is part of the sludge treatment process that produces biogas designed to be able to feed directly into the local gas network to heat homes, or as an alternative potential future option burnt in combined heat and power engines.
  - renewable energy generation via solar photovoltaic and associated battery energy storage system.
  - other ancillary development such as internal site access, utilities, including gas, electricity and communications and connection to the site drainage system.
  - a new vehicle access from Horningsea Road including for Heavy Goods Vehicles (HGV's) bringing sludge onto the site for treatment and other site traffic.
  - temporary construction works including compounds, temporary highway controls, accesses and signage, fencing and gates, security and safety



- measures, lighting, welfare facilities, communication control and telemetry infrastructure.
- decommissioning works to the existing Cambridge WWTP to cease its existing
  operational function and to facilitate the surrender of its operational permits
  including removal of pumps, isolation of plant, electrical connections and
  pipework, filling and capping of pipework, cleaning of tanks, pipes, screens
  and other structures, plant and machinery, works to decommission the
  potable water supply and works to restrict access to walkways, plant and
  machinery.
- 1.6.2 Additional elements, together with more information on the above features are provided in Chapter 2: Project Description of the Environmental Statement (App Doc Ref 5.2.2). Principles of Good Design have been used to inform the development of the project, which has been guided by the National Infrastructure Commission's Design Principles, advice from the Design Council and review by the Cambridgeshire Quality Panel, as described in the Design and Access Statement (App Doc Ref 7.6).
- 1.6.3 Construction activities, likely to take 3-4 years, will include the creation of a shaft to intercept waste water at the existing Cambridge WWTP and temporary intermediate shafts between the existing Cambridge WWTP and the proposed WWTP to launch and recover a micro-tunnel boring machine. The sequence and location of construction activities are also detailed in Chapter 2: Project Description of the Environmental Statement (App Doc Ref 5.2.2).
- 1.6.4 Towards the end of the construction period, commissioning of the Proposed Development will commence, lasting for between 6 months and 1 year.
- 1.6.5 The Proposed Development will also involve the decommissioning of the existing Cambridge WWTP at Cowley Road. This is secured by the Development Consent Order and the Outline Decommissioning Plan (Appendix 2.3, App Doc Ref 5.4.2.3) and involves activities necessary to take the existing plant out of operational use and to surrender its current operational permits.
- 1.6.6 Following decommissioning, the site of the existing plant will be made available in accordance with agreements already in place with Homes England and with the master developer appointed to deliver the redevelopment of North East Cambridge
- 1.6.7 Consent is not sought under the Development Consent Order for the subsequent demolition or redevelopment of the Cowley Road site, which, as described in Chapter 2: Project Description of the Environmental Statement (App Doc Ref 5.2.2) will be consented under a separate and future planning permission, by master developers, U+I and TOWN, appointed under the agreements described above.
- 1.6.8 The relationship between the Proposed Development, the scope of the draft DCO and the future demolition and redevelopment of the site at Cowley Road is set out in Figure 1.1, below.



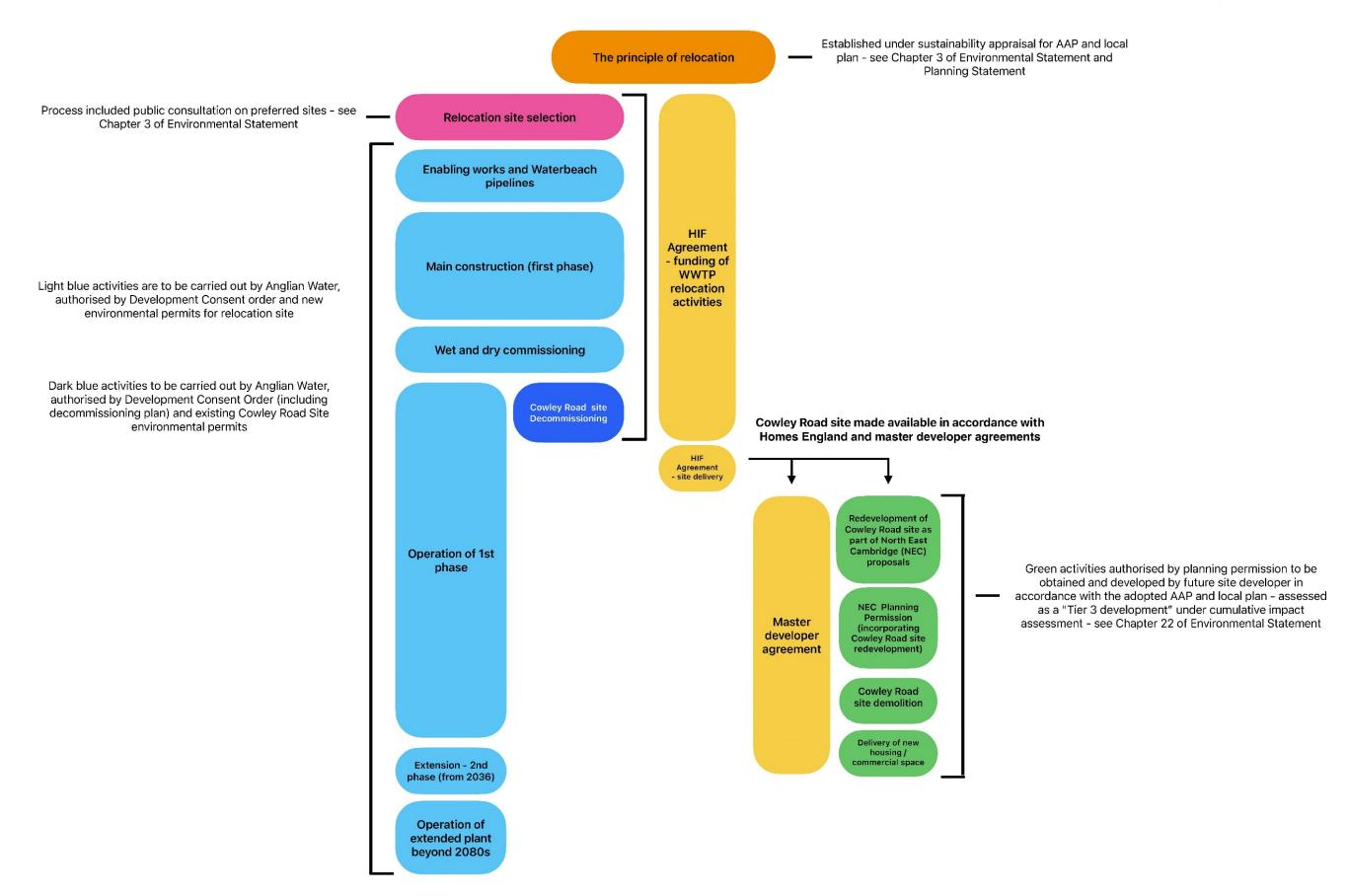


Figure 1.1: Scope of the draft DCO and the future demolition and redevelopment of the site at Cowley Road



# 1.7 Environmental mitigation

- 1.7.1 Through the environmental impact assessment process and community and technical stakeholder engagement the Proposed Development has incorporated comprehensive environmental mitigation, secured through the Development Consent Order.
- 1.7.2 This mitigation includes a Landscape, Ecological and Recreational Management Plan ("LERMP", Appendix 8.14, App Doc Ref 5.4.8.14) has been developed to complement regional and local initiatives, including the Wicken Fen Vision and the Cambridge Nature Network. The 22-hectare footprint of the plant is encircled by a landscaped and planted earth bank situated within the broader LERMP area of around 70-hectares,

# 1.8 Additional project benefits

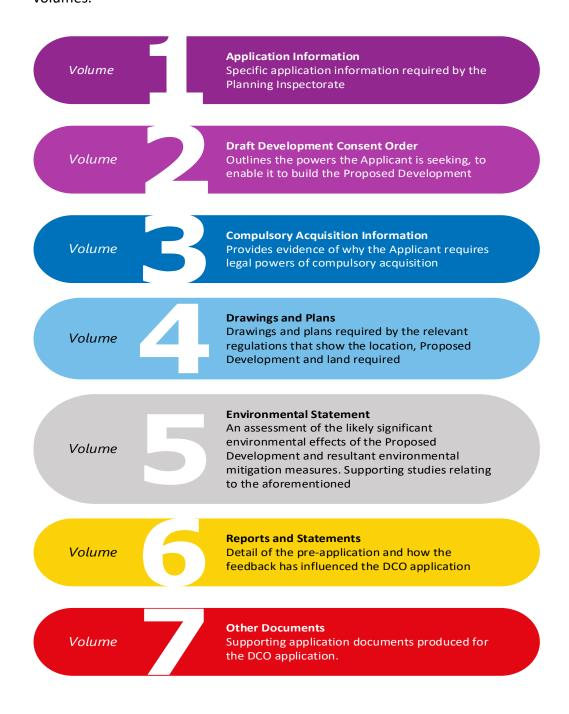
- 1.8.1 In addition to enabling housing growth and future economic development of the Greater Cambridge area the project will also give rise to a number of additional benefits including:
  - significantly reduced carbon emissions compared to the existing Cambridge WWTP, being operationally net zero and energy neutral, contributing to Anglian Water's ambition of being operationally net zero as a business by 2030.
  - greater resilience and improved storm management, meaning storm overflows and Combined Sewer Overflows (CSOs) are far less likely to occur. This means that, as Greater Cambridge continues to grow, the facility will be able to treat a greater volume of storm flows to a higher standard than would be the case at today's facility.
  - The proposed WWTP is being designed to reduce concentration in final treated effluent discharges of phosphorus, ammonia, total suspended solids and biological oxygen demand (BOD), compared to the existing Cambridge WWTP. This means that when the new facility starts to operate, water quality in the River Cam will improve.



# 2 Application documents

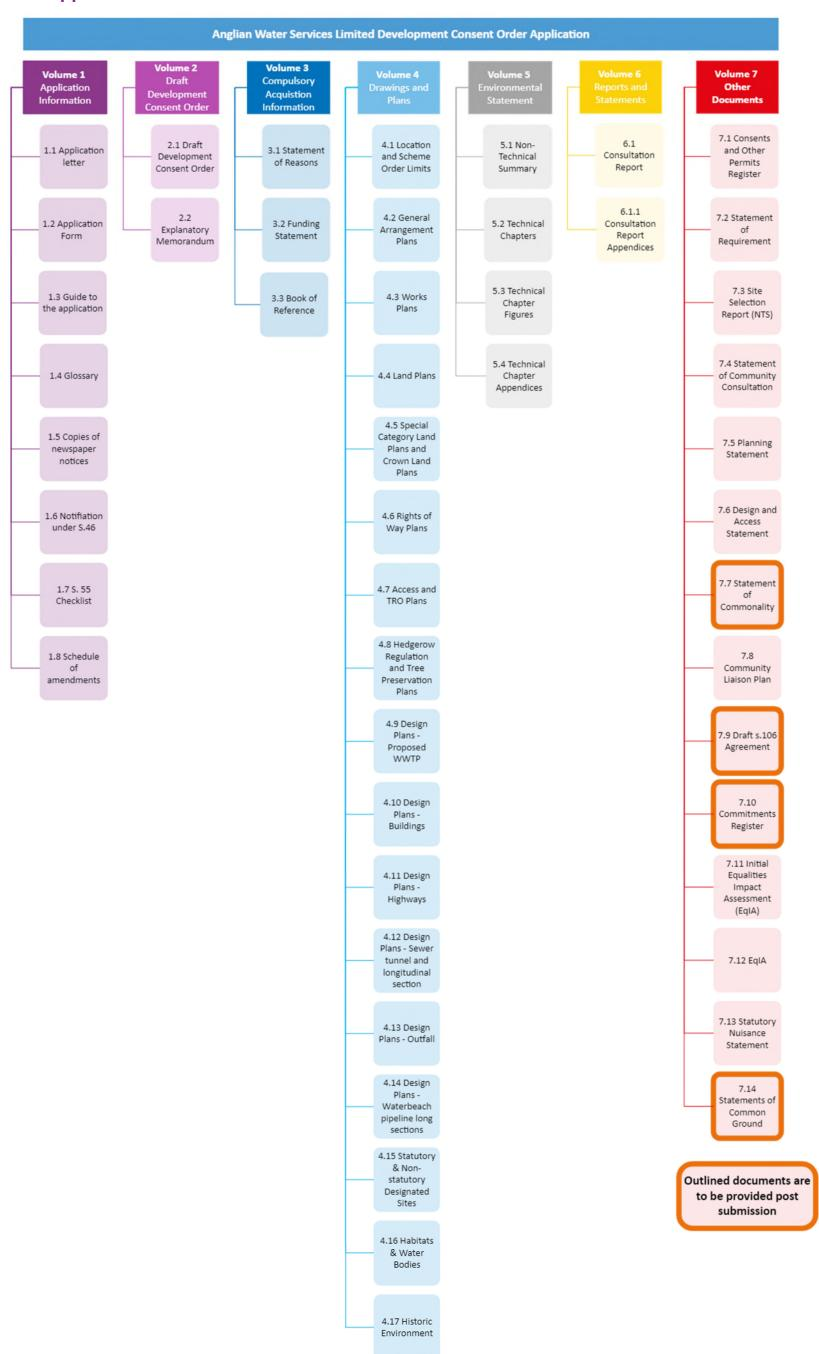
# 2.1 Summary of our DCO Application

2.1.1 Section 2.1 provides a summary of the reports, drawings and plans that make up our DCO application, these have been organized into seven colour-coded and numbered volumes.





# 2.2 DCO Application Structure





# 2.3 Document numbering

2.3.1 All documents submitted as part of the DCO application have been given unique and consistent document numbers to help with navigating the application. The figure provided below (Figure 2.1) shows how to understand the numbering which has been provided against each application document in Volumes 1, 2, 3, 6 and 7.

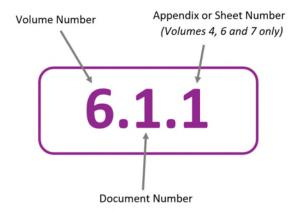


Figure 2.1: Example of document numbering

2.3.2 As the Environmental Statement (ES) has been split into 4 sub volumes comprising of the Non-Technical Summary (NTS), Technical Chapters, Technical Chapter Figures and Technical Chapter Appendices the following document numbering has been used (See Figure 2.2 below).

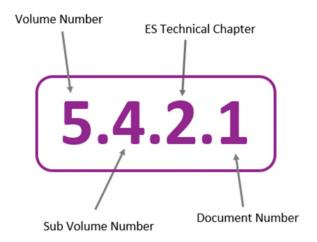


Figure 2.2: Example of the document numbering for the ES

2.3.3 All DCO application documents also receive document reference numbers from The Planning Inspectorate upon acceptance of the DCO application. These will be listed against each application document in Section 3 once allocated.

# 2.4 Application documents

2.4.1 This section provides a high-level plain English summary of each document submitted as part of the DCO application for the Proposed Development.



- 2.4.2 For anybody who is unfamiliar with the Proposed Development and the DCO application process, we recommend starting with the following application documents:
  - Consultation Report (Document Number: 6.1) sets out the approach taken
    to consulting the local community and stakeholders during the preapplication stage and how the feedback received influenced our DCO
    application;
  - Environmental Statement Non-Technical Summary (NTS) (Document Number: 5.1) Provides a concise description of the Environmental Impact Assessment (EIA) findings in a manner that can be easily read and understood. Provides helpful infographic on the general waste water treatment process from source to discharge.
  - Design and Access Statement (Document Number: 7.6) Sets out the design principals for the Proposed Development, what has influenced the design and how the principals have been met.
- 2.4.3 To access the DCO application documents visit the Planning Inspectorate website:

https://infrastructure.planninginspectorate.gov.uk/projects/eastern/cambridge-waste-water-treatment-plant-relocation/

# **Volume 1 – Application Information**

- **1.1 Application Letter** A covering letter to accompany the application.
- **1.2 Application Form** The formal application form for the Proposed Development.
- **1.3 Guide to the application** Provides a guide to the application for the Cambridge Waste Water Relocation Project with a live tracker to track the version history of application documents.
- **1.4 Glossary** An explanation of terminology used within the application documents for consistency purposes.
- **1.5 Copies of newspaper notices -** Shows the newspaper notices publicising consultation.
- **1.6 Notification under S.46** Letter to The Planning Inspectorate stating our intent to apply for a Development Consent Order.
- **1.7 Section 55 Checklist** Explains how the application satisfies the requirements for acceptance.



**1.8 Schedule of Amendments** – Sets out the feedback received within the Section 51 Advice letter and details how we have actioned that feedback and what documents have been revised as a result of those actions

#### Volume 2 – Draft Development Consent Order

- 2.1 Draft Development Consent Order Contains a list of all the work we propose to do and what we will do if consent is granted as well as the powers being sought to construct the Proposed Development.
- **2.2 Explanatory Memorandum** Explains the purpose and effect of each provision in the draft Development Consent Order (explaining, for example, why it is considered necessary).

#### **Volume 3 – Compulsory Acquisition Information**

- **3.1 Statement of Reasons** Provides an explanation of why we may require legal powers to compulsory purchase land to build the Proposed Development.
- **3.2 Funding Statement** Explains how the development including any compulsory purchase acquisitions, is proposed to be funded.
- **3.3 Book of Reference** Identifies everyone who has a legal interest in the land affected by our proposals. Category 1, 2 and 3.

#### **Volume 4 – Drawings and Plans**

- **4.1 Location and Scheme Order Limits Plan** Identifies the boundaries referred to as the Scheme Order Limits for the Proposed Development.
- **4.2 General Arrangement Plans** Depict the arrangement of the Proposed Development we are seeking consent for.
- **4.3 Works Plans** Identifies the Scheme Order Limits and the location of the works for which the development consent is sought.
- **4.4 Land Plans** Plans showing the boundary within which we propose to build the Proposed Development and the land owned by different people.
- **4.5 Special Category Land Plans and Crown Land Plans** Plans showing the area of land owned by the Crown and other parties defined as Special Category.



- **4.6 Rights of Way Plans** Plans showing any changes proposed to public roads, footpaths and bridleways and access to these.
- **4.7 Access and Traffic Regulation Order Plans** Presents the location / extents of Traffic Regulation Order powers to be acquired through the Development Consent Order.
- **4.8 Hedgerow Regulations and Tree Preservation Plans** Presents the location / extents of hedgerows, meeting Hedgerow Regulations 1997 criteria, to be physically affected by the Proposed Development through powers in the Development Consent Order, which will disapply the need to seek Hedgerow Regulations 1997 consent for those hedgerows.
- **4.9 Design Plans Proposed Waste Water Treatment Works** Indicative detailed plans of the gateway building and workshop for which we are seeking consent for.
- **4.10 Design Plans Buildings Indicative detailed plans of the proposed WWTP** for which we are seeking consent for.
- **4.11 Design Plans Highways & Site Access** Indicative detailed plans of the permeant site access and highways improvements for which we are seeking consent for.
- **4.12** Design Plans Waste Water Transfer Tunnel & Longitudinal Section Indicative detailed plans of transfer tunnel from the existing Cambridge WWTP to the proposed WWTP.
- **4.13 Design Plans Outfall & Final Effluent and Storm Pipeline Indicative detailed plans of the outfall and final effluent and storm pipeline.**
- **4.14 Design Plans Waterbeach Pipeline** Indicative detailed plans of the twin pipelines (rising mains).
- **4.15 Statutory and Non-statutory Designated Sites** Plans showing the locations of statutory and non-statutory designated sites in relation to the Scheme Order Limits
- **4.16 Habitats and Water Bodies** Plans showing the locations of various habitats as required by the APFP regulations 5(2)I and water bodies from the River Basin Management Plan.
- **4.17 Historic Environment** Plans showing the locations of statutory and non-statutory historic designations in relation to the Scheme Order Limits



#### **Volume 5 – Environmental Statement**

- **5.1 Non-Technical Summary** A non-technical summary of the Environmental Statement
- **5.2 Environmental Statement Technical Chapters**
- **5.2.1 Chapter 1 Introduction** An introduction to the Environmental Statement
- **5.2.2 Chapter 2 Project Description** The description of the Proposed Development referred to throughout the Environmental Statement
- **5.2.3 Chapter 3 Alternatives** Details the need for the Proposed Development and the alternative options considered.
- **5.2.4 Chapter 4 Consultation** Outlines how we have consulted with statutory and non-statutory stakeholders throughout the EIA process.
- **5.2.5 Chapter 5 EIA Methodology** Outlines the approach and methodology adopted in the preparation of the ES
- **5.2.6 Chapter 6 Agricultural land and Soils** Assesses the potential impact of the Proposed Development on agricultural land and on farm enterprises operating within the proposed development.
- **5.2.7 Chapter 7 Air Quality** Assesses the potential impact of the Proposed Development on air quality, for example emissions to air as a result of the construction of the Proposed Development.
- **5.2.8 Chapter 8 Biodiversity** Assesses the potential impact of the Proposed Development on natures sites and protected habitats and species.
- **5.2.9 Chapter 9 Climate Resilience** Assesses the potential impacts of climate change on the Proposed Development during its operation and maintenance phase under future projected climatic conditions.
- **5.2.10 Chapter 10 Carbon** Assesses the potential impacts of the Proposed Development on greenhouse gas emissions (GHGs) (commonly referred to as carbon emissions) during its construction (including commissioning), operation and maintenance, and decommissioning phases (draining and cleaning of tanks).
- **5.2.11 Chapter 11 Community** Assesses the potential impact of the Proposed Development on the community.
- **5.2.12 Chapter 12 Health** Assesses the potential impact of the Proposed Development on human health.



- **5.2.13 Chapter 13 Historic Environment** Assesses the potential impact of the Proposed Development on archaeological remains and heritage assets.
- **5.2.14 Chapter 14 Land Quality** Assesses the risk of ground contamination.
- **5.2.15 Chapter 15 Landscape and Visual Amenity** Assesses the potential impact of the Proposed Development on features and characteristics that shape the landscape and important views.
- **5.2.16 Chapter 16 Material Resources and Waste** Assesses the potential impact of the Proposed Development on material resources and waste, for example the potential impact upon local landfill capacity as a result of waste generated by the Proposed Development.
- **5.2.17 Chapter 17 Noise and Vibration** Assesses the potential impact of noise and vibration generated as result of the construction and operation of the Proposed Development.
- **5.2.18 Chapter 18 Odour** Assesses the potential impact of odour emitted as result of the operation of the Proposed Development.
- **5.2.19 Chapter 19 Traffic and Transport** Assess the potential impact of the Proposed Development on the transport network such as roads, public rights of way, footpaths, public bridleways, byways, railways, rivers and cycle routes.
- **5.2.20 Chapter 20 Water Resources** Assesses the potential impact of the Proposed Development on flooding and water quality.
- **5.2.21 Chapter 21 Major Accidents and Disasters** An assessment of the vulnerability of the Proposed Development to major accidents and disasters.
- **5.2.21 Chapter 22 Cumulative Effects** An assessment of how the effects of the Proposed Development could combined with other existing and/or approved developments.
- 5.3 Environmental Statement Book of Figures
- **5.3 Technical Chapter figures** Figures referred to in the Chapters of the Environmental Statement.
- **5.4 Environmental Statement Appendices**
- **5.4 Technical Chapter Appendices** Baseline information, supporting studies and management plans that either inform the assessment, support the conclusions of the assessment or secure commitments to mitigation relied upon within the Environmental Statement.



#### **Volume 6 – Reports and Statements**

- **6.1 Consultation Report** Provides an account of the pre-application consultation undertaken on the scheme. Including statutory consultees under sections 42, 47 and 48 of the PA2008. The document also summarises the relevant responses received as part of the pre-application consultation, and how these have been taken into account in the DCO Design.
- **6.1.1 to 6.1.34 Consultation Report Appendices** Presents evidence that demonstrates compliance with the requirements of The Planning Act 2008.

#### **Volume 7 – Other Documents**

- **7.1 Consents and Other Permits Register** Lists and briefly describes any other consents, licenses and permits that the Proposed Development might need to enable it to be constructed and operated.
- **7.2 Statement of Requirement** Describes what is required from a new waste water treatment plant from a technical, process and operational perspective to inform the subsequent site selection process.
- **7.3 Site Selection Report (Non-technical Summary)** Details the assessment methodology and subsequent assessment of the short-listed sites for the proposed development.
- **7.4 Statement of Community Consultation** Sets out how we proposed to consult people living with in the vicinity of the Proposed Development about new proposals.
- **7.5 Planning Statement** Overall Planning justification for the Proposed Development in the context of NPS policy framework
- **7.6 Design and Access Statement** Description of design components of scheme and summary of how design has been developed through process.
- **7.7 Statement of Commonality** Sets out where the common areas are between Statements of Common Ground. This document will be a live document which is updated during the examination process. *These will be submitted post submission*.
- **7.8 Community Liaison Plan** Outlines our approach to engaging and notifying members of the public and stakeholders during the construction phase.
- **7.9 Draft Section 106 Agreement** Agreement with the Local Planning Authority to secure certain mitigation measures that can't be secured through provisions of



the Development Consent Order (e.g. payment of money, offsite mitigation). *These will be submitted post submission.* 

- **7.10 Commitments Register** Presents the mitigation measures outlined in the EIA process and how they will be secured as part of the DCO. *These will be submitted post submission*.
- **7.11 Initial Equalities Impact Assessment** Sets scope for the Equalities Impact Assessment.
- **7.12 Equalities Impact Assessment** Provides a detailed assessment of any potential equalities effects that would be generated by the Proposed Development.
- **7.13 Statutory Nuisance Statement** Describes the relevant nuisances as defined in the Environmental Protection Act 1990 which are a result of the Proposed Development.
- **7.14 Statements of Common Ground** Statements of Common Ground are an established means in the planning process of allowing all parties to identify and so focus on specific issues that may need to be addressed during the examination. **These will be submitted post submission.**



# 3 Master Document List and Revision History

3.1.1 Table 3.1 below provides a comprehensive live list of the application documents submitted to date. As the DCO application progresses through the acceptance and examination phases the version history and submission dates will updated accordingly. For ease of navigation the documents are set out in the colour coded and numbered volumes presented in Section 2 of this document. Colour coded rows also indicate the documents status as per below.

# Version has been superseded Latest version New documentation not part of the original submission

Cambridge Waste Water Treatment Relocation Project Guide to the Application

Table 3.1: Master list of documents submitted to The Planning Authority



Master Docum	ent List - Subm	issions made	to the Planning Inspect	orate		
Application	Circ List - Subin	iissions maac	to the Flaming inspect			
Document	PINS Ref	Version	Submission Date	DELIVERABLE (TITLE)	Short description of the change	Hyperlink to last published version
Reference VOLUME 1 - AF	PPLICATION INI	FORMATION				
1.1	APP-001	02	April 2023	Application Letter		https://infrastructure.planninginspectorate.gov.uk/wp-content/ipc/uploads/projects/WW010003/WW010003-000533-1.1%20Application%20Letter.pdf
1.2	APP-002	02	April 2023	Application Form		https://infrastructure.planninginspectorate.gov.uk/wp-content/ipc/uploads/projects/WW010003/WW010003-000534-1.2%20Application%20Form.pdf
<del>1.3</del>	APP-003	<del>02</del>	April 2023-	Guide to application		https://infrastructure.planninginspectorate.gov.uk/wp-content/ipc/uploads/projects/WW010003/WW010003-
1.3	AFF-003	02	April 2025	· ·		000535-1.3%20Guide%20to%20the%20Application.pdf
1.3		03	September 2023	Guide to application	Master Document List updated to reflect new or updated submissions made to the Planning Inspectorate on the 29th of September 2023	
1.4	APP-004	02	April 2023	Glossary		https://infrastructure.planninginspectorate.gov.uk/wp-content/ipc/uploads/projects/WW010003/WW010003-000527-1.4%20Generic%20Glossary.pdf
1.5	APP-005	01	April 2023	Copies of newspaper notices		https://infrastructure.planninginspectorate.gov.uk/wp-content/ipc/uploads/projects/WW010003/WW010003-
		-	- <del> </del>			000528-1.5%20Copies%20of%20newspaper%20notices.pdf
1.6	APP-006	01	April 2023	Notification under S.46		https://infrastructure.planninginspectorate.gov.uk/wp-content/ipc/uploads/projects/WW010003/WW010003-000529-1.6%20Notification%20under%20S.%2046.pdf
1.7	APP-007	01	April 2023	Section 55 Checklist		https://infrastructure.planninginspectorate.gov.uk/wp-content/ipc/uploads/projects/WW010003/WW010003-
1.7	AFF-007	01	Артіі 2023	Section 33 Checkinst		000529-1.6%20Notification%20under%20S.%2046.pdf
1.8	APP-008	01	April 2023	Schedule of Amendments to the DCO application		https://infrastructure.planninginspectorate.gov.uk/wp-content/ipc/uploads/projects/WW010003/WW010003
VOLUME 2 - DF	RAFT DEVELOPI	MENT CONSE	NT ORDER AND RELATE	D DOCUMENTS		000531-1.8%20Schedule%20of%20Amendments%20to%20the%20DCO%20Application.pdf
<del>2.1</del>	APP-009	<del>02</del>	April 2023	Draft Development Consent Order		https://infrastructure.planninginspectorate.gov.uk/wp-content/ipc/uploads/projects/WW010003/WW010003-
2.1	APP 003	03	29 September 2023		Updated in line with the comments in Procedural Decision dated 10.08.2023	000536-2.1%20Draft%20Development%20Consent%20Order.pdf
2.1	APP 003	03	·	·	Tracked changes against original submission version dated April 2023	
2.2	APP-010	02	April 2023	Explanatory memorandum		https://infrastructure.planninginspectorate.gov.uk/wp-content/ipc/uploads/projects/WW010003/WW010003-
						000537-2.2%20Explanatory%20Memorandum.pdf
2.3	APP-011	02	April 2023	DCO Validation Report		https://infrastructure.planninginspectorate.gov.uk/wp-content/ipc/uploads/projects/WW010003/WW010003-000538-2.3%20DCO%20Validation%20Report.pdf
2.4	OMPULSORY A	01		DCO Changes Tracker		
3.1	APP-012	02	April 2023	Statement of Reasons		https://infrastructure.planninginspectorate.gov.uk/wp-content/ipc/uploads/projects/WW010003/WW010003-00054
	7.11 022		•		Updated to provide a clearer version of Figure 1.1 and Paragraph 9.1.3 has been updated to	3.1%20Statement%20of%20Reasons.pdf
3.1		03	·		reference the Conservation of Habitats and Species Regulations 2017.	
3.1	APP-013	03 02	September 2023 April 2023	Statement of Reasons (tracked) Funding Statement	Tracked changes against original submission version dated April 2023	https://infrastructure.planninginspectorate.gov.uk/wp-content/ipc/uploads/projects/WW010003/WW010003-
3.3	APP-014	02	April 2023	Book of Reference		000542-3.2%20Funding%20Statement.pdf https://infrastructure.planninginspectorate.gov.uk/wp-content/ipc/uploads/projects/WW010003/WW010003-
3.3	A11 014	03	April 2023		Amended to comply with Procedural Decision dated 10.08.2023.	000540-3.3%20Book%20of%20Reference.pdf
3.3		03	April 2023		Tracked changes against original submission version dated April 2023	
	RAWINGS/PLAI nd Scheme Ord		S			
4.1	APP-015	C01	April 2023	Location and Scheme Order Limits Plan		https://infrastructure.planninginspectorate.gov.uk/wp-content/ipc/uploads/projects/WW010003/WW010003-
			Αριίί 2023	Exception and scriente order Elimits Fian		000557-4.1%20Location%20and%20Scheme%20Order%20Limits%20Plan.pdf
4.2 General Ari 4.2.0	APP-016	CO1	April 2023	General Arrangement Plans - Key Plan		
4.2.1	APP-016	C01	April 2023	General Arrangement Plans - Sheet 1		
4.2.2	APP-016	C01	April 2023	General Arrangement Plans - Sheet 2		
4.2.3	APP-016	C01	April 2023	General Arrangement Plans - Sheet 3		
4.2.4	APP-016	C01	April 2023	General Arrangement Plans - Sheet 4		https://infrastructure.planninginspectorate.gov.uk/wp-content/ipc/uploads/projects/WW010003/WW010003-
4.2.5	APP-016	C01		General Arrangement Plans - Sheet 5		000558-4.2%20General%20Arrangement%20Plans.pdf
4.2.6 4.2.7	APP-016 APP-016	C01	April 2023 April 2023	General Arrangement Plans - Sheet 6 General Arrangement Plans - Sheet 7		_
4.2.8	APP-016	C01	April 2023	General Arrangement Plans - Sheet 8		
4.2.9	APP-016	C01	April 2023	General Arrangement Plans - Sheet 9		
4.2.10	APP-016	C01	April 2023	General Arrangement Plans - Sheet 10		
4.3 Works Plan						
4.3.0	APP-017	C02	April 2023	Works Plans - Key Plan		
4.3.1	APP-017	C02	April 2023	Works Plans - Sheet 1		
4.3.2	APP-017	C02	April 2023	Works Plans - Sheet 2		_
4.3.3	APP-017 APP-017	C02	April 2023 April 2023	Works Plans - Sheet 3 Works Plans - Sheet 4		
4.3.4	APP-017 APP-017	C02	April 2023 April 2023	Works Plans - Sheet 4  Works Plans - Sheet 5		https://infrastructure.planninginspectorate.gov.uk/wp-content/ipc/uploads/projects/WW010003/WW010003-000559-4.3%20Works%20Plans.pdf
4.3.6	APP-017	C02	April 2023	Works Plans - Sheet 6		SOCIAL PROPERTY OF THE PROPERT
4.3.7	APP-017	C02	April 2023	Works Plans - Sheet 7		
		C02	April 2023	Works Plans - Sheet 8		
4.3.8	APP-017	C02	<u> </u>			_
4.3.8 4.3.9 4.3.10	APP-017 APP-017 APP-017	C02 C02	April 2023 April 2023 April 2023	Works Plans - Sheet 9 Works Plans - Sheet 10		

4.4. 1.01						
4.4 Land Plans						
4.4.0	APP-018	01	April 2023	Land Plans - Key Plan		
4.4.1	APP-018	01	April 2023	Land Plans - Sheet 1		
4.4.2	APP-018	01	April 2023	Land Plans - Sheet 2		
4.4.3	APP-018 APP-018	01 01	April 2023 April 2023	Land Plans - Sheet 3 Land Plans - Sheet 4		
4.4.5	APP-018	01	April 2023	Land Plans - Sheet 5		https://infrastructure.planninginspectorate.gov.uk/wp-content/ipc/uploads/projects/WW010003/WW010003- 000543-4.4%20Land%20Plans.pdf
4.4.6	APP-018	01	April 2023	Land Plans - Sheet 6		000343-4.47820LdHu7820F1dHS.pui
4.4.7	APP-018	01	April 2023	Land Plans - Sheet 7		
4.4.8	APP-018	01	April 2023	Land Plans - Sheet 8		
4.4.9	APP-018	01	April 2023	Land Plans - Sheet 9		
4.4.10	APP-018	01	April 2023	Land Plans - Sheet 10		
4.5 Special Cate	egory Land Plan	ns and Crown				
4.5.1	APP-019	01	April 2023	Special Category Land Plans and Crown Land Plans - Sheet 1		https://infrastructure.planninginspectorate.gov.uk/wp-content/ipc/uploads/projects/WW010003/WW010003-000544-4.5%20Special%20Category%20Land%20and%20Crown%20Land%20Plans.pdf
4.5.2	APP-019	01	April 2023	Special Category Land Plans and Crown Land Plans - Sheet 2		000544-4.5%20Special%20Category%20Land%20and%20Crown%20Land%20Plans.pdr
4.6 Rights of W	ay Plans					
4.6.0		C01	April 2023	Rights of Way Plans - Key Plan		
4.6.1		C01	April 2023	Rights of Way Plans - Sheet 1		
4.6.2		C01	April 2023	Rights of Way Plans - Sheet 2		
4.6.3		C01	April 2023	Rights of Way Plans - Sheet 3		
4.6.4		C01	April 2023	Rights of Way Plans - Sheet 4		https://infrastructure.planninginspectorate.gov.uk/wp-content/ipc/uploads/projects/WW010003/WW010003-
4.6.5 4.6.6		C01	April 2023 April 2023	Rights of Way Plans - Sheet 5 Rights of Way Plans - Sheet 6		000545-4.6%20Rights%20of%20Way%20Plans.pdf
4.6.7		C01	April 2023	Rights of Way Plans - Sheet 7		
4.6.8		C01	April 2023	Rights of Way Plans - Sheet 8		
4.6.8		C02	September 2023		FP130/8 changed to BW130/8	
4.6.9		C01	April 2023	Rights of Way Plans - Sheet 9	-	
4.6.10		C01	April 2023	Rights of Way Plans - Sheet 10		
4.7 Access and	Traffic Regulat	tion Order Pla	ns			
4.7.0	APP-021	C01	April 2023	Access and Traffic Regulation Order Plans - Key Plan		
4.7.1	APP-021	C01	April 2023	Access and Traffic Regulation Order Plans - Sheet 1		
4.7.2	APP-021	C01	April 2023	Access and Traffic Regulation Order Plans - Sheet 2		
4.7.3	APP-021	C01	April 2023	Access and Traffic Regulation Order Plans - Sheet 3		
4.7.4	APP-021	C01	April 2023	Access and Traffic Regulation Order Plans - Sheet 4		https://infrastructure.planninginspectorate.gov.uk/wp-content/ipc/uploads/projects/WW010003/WW010003-
4.7.5 4.7.6	APP-021 APP-021	C01	April 2023 April 2023	Access and Traffic Regulation Order Plans - Sheet 5  Access and Traffic Regulation Order Plans - Sheet 6		000546-4.7%20Access%20&%20TRO%20Plans%20Sheet.pdf
4.7.6	APP-021 APP-021	C01	April 2023 April 2023	Access and Traffic Regulation Order Plans - Sheet 6  Access and Traffic Regulation Order Plans - Sheet 7		
4.7.8	APP-021	C02	April 2023	Access and Traffic Regulation Order Plans - Sheet 8		
4.7.9	APP-021	C01	April 2023	Access and Traffic Regulation Order Plans - Sheet 9		
4.7.10	APP-021	C01	April 2023	Access and Traffic Regulation Order Plans - Sheet 10		
4.8 Hedgerow F			ation Plans			
4.8.0	APP-022	C01	April 2023	Hedgerow Regulations and Tree Preservation Plans - Key Plan		
4.8.1	APP-022	C01	April 2023	Hedgerow Regulations and Tree Preservation Plans - Sheet 1		
4.8.2	APP-022 APP-022	C01	April 2023 April 2023	Hedgerow Regulations and Tree Preservation Plans - Sheet 2 Hedgerow Regulations and Tree Preservation Plans - Sheet 3		
4.8.4	APP-022	C01	April 2023	Hedgerow Regulations and Tree Preservation Plans - Sheet 3		
4.8.5	APP-022	C01	April 2023	Hedgerow Regulations and Tree Preservation Plans - Sheet 5		https://infrastructure.planninginspectorate.gov.uk/wp-content/ipc/uploads/projects/WW010003/WW010003-
4.8.6	APP-022	C01	April 2023	Hedgerow Regulations and Tree Preservation Plans - Sheet 6		000547-4.8%20Hedgerow%20Regulation%20and%20Tree%20Preservation%20Plans.pdf
4.8.7	APP-022	C01	April 2023	Hedgerow Regulations and Tree Preservation Plans - Sheet 7		
4.8.8	APP-022	C01	April 2023	Hedgerow Regulations and Tree Preservation Plans - Sheet 8		
4.8.9	APP-022	C01	April 2023	Hedgerow Regulations and Tree Preservation Plans - Sheet 9		
4.8.10	APP-022	CO1	April 2023	Hedgerow Regulations and Tree Preservation Plans - Sheet 10		
4.9 Design Plan		Vaste Water T C01	reatment Plant	Design Plans - Proposed Waste Water Treatment Plant- Site Layout Plan		
4.9.1	APP-023		April 2023	Design Plans - Proposed Waste Water Treatment Plant - Site Layout Plan  Design Plans - Proposed Waste Water Treatment Plant - Site Layout Plan Sections		
4.9.2	APP-023	C01	April 2023	A & B		https://infrastructure.planninginspectorate.gov.uk/wp-content/ipc/uploads/projects/WW010003/WW010003-
403	A DD 022	C01	A ==:1 2022	Design Plans - Proposed Waste Water Treatment Plant- Site Layout Plan Section C		000548-4.9%20Design%20Plans%20-%20Proposed%20Waste%20Water%20Treatment%20Plant.pdf
4.9.3	APP-023	C01	April 2023	& D		
4.10 Design Pla						
4.10.1	APP-024	C01	April 2023	Design Plans - Buildings - Gateway building floor and roof plans		https://infrastructure.planninginspectorate.gov.uk/wp-content/ipc/uploads/projects/WW010003/WW010003-
4.10.2	APP-024	C01	April 2023	Design Plans - Buildings - Gateway building elevations		000549-4.10%20Design%20Plans%20-%20Buildings.pdf
4.10.3 4.11 Design Pla	APP-024	C01	April 2023	Design Plans - Buildings - Workshop elevation and floor and roof plans		
4.11.1	APP-025	C01	April 2023	Design Plans - Highways - Horningsea Road & Proposed WWTP access layout plan		
4.11.2	APP-025	C01	April 2023	Design Plans - Highways - Horningsea Road works cross section		
	APP-025	C01	April 2023	Design Plans - Highways - Proposed WWTP entrance and visitor car park layout		https://infractructure.planninginenceterate.gov.uk/un.content/ing/unleade/projecte/MMM040003/MMM040003
4.11.3	APP-025	COI	April 2023	plan		https://infrastructure.planninginspectorate.gov.uk/wp-content/ipc/uploads/projects/WW010003/WW010003- 000550-4.11%20Design%20Plans%20-%20Highways%20and%20Site%20Access.pdf
4.11.4	APP-025	C01	April 2023	Design Plans - Highways - Proposed WWTP entrance and visitor car park surface		
7144.7	025		, ipi ii 2020	water drainage		
4.11.5	APP-025	C01	April 2023	Design Plans - Highways - Horningsea Road & Proposed WWTP access layout plan		
			tudinal section			
4.12 Design Pla	ns - Sewer turi	ner and longit	admar section			
4.12	APP-026	C01	April 2023	Design Plan - Sewer tunnel and longitudinal section		https://infrastructure.planninginspectorate.gov.uk/wp-content/ipc/uploads/projects/WW010003/WW010003-
						000551-4.12%20Design%20Plans%20-%20Sewage%20Tunnel%20and%20Longitudinal%20Sections.pdf

4.12 Design Die	ves Outfall					
4.13 Design Pla 4.13.1	APP-027	C01	April 2023	Design Blanc Outfall Final offluent longitudinal section		
4.13.1	APP-027 APP-027	C01	April 2023	Design Plans - Outfall - Final effluent longitudinal section  Design Plans - Outfall - Storm pipeline longitudinal section		
4.13.3	APP-027	C01	April 2023	Design Plans - Outfall - Outfall layout plan		https://infrastructure.planninginspectorate.gov.uk/wp-content/ipc/uploads/projects/WW010003/WW010003-
4.13.4	APP-027	C01	April 2023	Design Plans - Outfall - Outfall rayout plan  Design Plans - Outfall - Outfall cross sections		000552-4.13%20Design%20Plans%20-%20Outfall.pdf
4.13.5	APP-027	C01	April 2023	Design Plans - Outfall - Outfall cross sections  Design Plans - Outfall - Outfall river frontage		
	ins Waterbeach			Design Flans - Outrain - Outrain river frontage		
4.14.0	APP-028	C01	April 2023	Design Plans - Waterbeach Pipeline Long Sections - Key Plan		
4.14.1	APP-028	C01	April 2023	Design Plans - Waterbeach Pipeline Long Sections - Sheet 1		
4.14.2	APP-028	C01	April 2023	Design Plans - Waterbeach Pipeline Long Sections - Sheet 2		
4.14.3	APP-028	C01	April 2023	Design Plans - Waterbeach Pipeline Long Sections - Sheet 3		
4.14.4	APP-028	C01	April 2023	Design Plans - Waterbeach Pipeline Long Sections - Sheet 4		
4.14.5	APP-028	C01	April 2023	Design Plans - Waterbeach Pipeline Long Sections - Sheet 5		
4.14.6	APP-028	C01	April 2023	Design Plans - Waterbeach Pipeline Long Sections - Sheet 6		https://infrastructure.planninginspectorate.gov.uk/wp-content/ipc/uploads/projects/WW010003/WW010003-
4.14.7	APP-028	C01	April 2023	Design Plans - Waterbeach Pipeline Long Sections - Sheet 7		000553-4.14%20Design%20Plans%20-%20Waterbeach%20pipeline%20long%20sections.pdf
4.14.8	APP-028	C01	April 2023	Design Plans - Waterbeach Pipeline Long Sections - Sheet 8		
4.14.9	APP-028	C01	April 2023	Design Plans - Waterbeach Pipeline Long Sections - Sheet 9		
4.14.10	APP-028	C01	April 2023	Design Plans - Waterbeach Pipeline Long Sections - Sheet 10		
4.14.11	APP-028	C01	April 2023	Design Plans - Waterbeach Pipeline Long Sections - Sheet 11		
4.14.12	APP-028	C01	April 2023	Design Plans - Waterbeach Pipeline Long Sections - Sheet 12		
	and Non-statut	ory Designat	•			
4.15.0	APP-029	01	April 2023	Statutory and Non-statutory Designated Sites - Key Plan		
4.15.1	APP-029	01	April 2023	Statutory and Non-statutory Designated Sites - Sheet 1		
4.15.2	APP-029	01	April 2023	Statutory and Non-statutory Designated Sites - Sheet 2		
4.15.3	APP-029	01	April 2023	Statutory and Non-statutory Designated Sites - Sheet 3		
4.15.4	APP-029	01	April 2023	Statutory and Non-statutory Designated Sites - Sheet 4		https://infrastructure.planninginspectorate.gov.uk/wp-content/ipc/uploads/projects/WW010003/WW010003- 000554-4.15%20Statutory%20and%20Non-statutory%20Designated%20Sites%20Plans.pdf
4.15.5	APP-029	01	April 2023	Statutory and Non-statutory Designated Sites - Sheet 5		UUUUUH-SIALUOTY/6ZUOTALUUUTY/6ZUAHU/6ZUNUT-SIALUOTY/6ZUDESIGNATEG/6ZUOTES/6ZUPTANS.pof
4.15.6	APP-029	01	April 2023	Statutory and Non-statutory Designated Sites - Sheet 6		
4.15.7	APP-029	01	April 2023	Statutory and Non-statutory Designated Sites - Sheet 7		
4.15.8	APP-029	01	April 2023	Statutory and Non-statutory Designated Sites - Sheet 8		
4.16 Habitats a	nd Water Bodi	es				
4.16.0	APP-030	01	April 2023	Habitats and Water Bodies - Key Plan		
4.16.1	APP-030	01	April 2023	Habitats and Water Bodies - Sheet 1		
4.16.2	APP-030	01	April 2023	Habitats and Water Bodies - Sheet 2		
4.16.3	APP-030	01	April 2023	Habitats and Water Bodies - Sheet 3		
4.16.4	APP-030	01	April 2023	Habitats and Water Bodies - Sheet 4		https://infrastructure.planninginspectorate.gov.uk/wp-content/ipc/uploads/projects/WW010003/WW010003- 000555-4.16%20Habitats%20and%20Water%20Bodies%20Plans.pdf
4.16.5	APP-030	01	April 2023	Habitats and Water Bodies - Sheet 5		000505-4. 10 /0201 labitats /020a lab/2020 vater /020Dodies /0201 latis.pur
4.16.6	APP-030	01	April 2023	Habitats and Water Bodies - Sheet 6		
4.16.7	APP-030	01	April 2023	Habitats and Water Bodies - Sheet 7		
4.16.8	APP-030	01	April 2023	Habitats and Water Bodies - Sheet 8		
4.17 Historic Er	nvironment					
4.17.0	APP-031	01	April 2023	Historic Environment - Key Plan		
4.17.1	APP-031	01	April 2023	Historic Environment - Sheet 1		
4.17.2	APP-031	01	April 2023	Historic Environment - Sheet 2		
4.17.3	APP-031	01	April 2023	Historic Environment - Sheet 3		har a Wafa a track and a salar
4.17.4	APP-031	01	April 2023	Historic Environment - Sheet 4		https://infrastructure.planninginspectorate.gov.uk/wp-content/ipc/uploads/projects/WW010003/WW010003- 000556-4.17%20Historic%20Environment%20Plans.pdf
4.17.5	APP-031	01	April 2023	Historic Environment - Sheet 5		SOCIAL TO PARTIE ALL P
4.17.6	APP-031	01	April 2023	Historic Environment - Sheet 6		
4.17.7	APP-031	01	April 2023	Historic Environment - Sheet 7		
4.17.8	APP-031	01	April 2023	Historic Environment - Sheet 8		
<b>VOLUME 5 - EN</b>	IVIRONMENTA	L STATEMEN	T AND RELATED DOCUM	MENTS		
<b>VOLUME 5.1 EN</b>	NVIRONMENTA	L STATEMEN	IT - NON TECHNICAL SU	MMARY		
5.1	APP-032	02	April 2023	Environmental Statement - Non Technical Summary		https://infrastructure.planninginspectorate.gov.uk/wp-content/ipc/uploads/projects/WW010003/WW010003-
VOLUME 5.3-58	NVIRONMENTA	I STATEMEN	I IT - TECHNICAL CHAPTEI	DS		000739-5.1%20Non-Technical%20Summary.pdf
VOLUME 3.2 EN		L-STATEIVIEIV	I TECHNICAE CHAPTE			
5.2.1	APP-033	02	April 2023	Chapter 1 Introduction		https://infrastructure.planninginspectorate.gov.uk/wp-content/ipc/uploads/projects/WW010003/WW010003-
			'	<u>'</u>		000609-5.2.1%20ES%20Volume%202%20Chapter%201%20Introduction.pdf
	455.634	0.2	4 11 2022			har a Wafa a track and a salar
5.2.2	APP-034	02	April 2023	Chapter 2 Project Description		https://infrastructure.planninginspectorate.gov.uk/wp-content/ipc/uploads/projects/WW010003/WW010003-000620-5.2.2%20ES%20Volume%202%20Chapter%202%20Project%20Description.pdf
						000020-3.2.2 /020L3 /020V0ldille /0202 /020Onapter /0202 /020F10ject /020Description.pdf
<del>5.2.3</del>	APP-035	<del>02</del>	April 2023	Chapter 3 Site Selection and Alternatives		https://infrastructure.planninginspectorate.gov.uk/wp-content/ipc/uploads/projects/WW010003/WW010003-
						000624-5.2.3%20ES%20Volume%202%20Chapter%203%20Site%20Selection%20and%20Alternatives.pdf
5.2.3		03	September 2023	Chapter 3 Site Selection and Alternatives	Updated to provide clearer versions of Figure 6.1 to 6.4	
5.2.3		03	September 2023	Chapter 3 Site Selection and Alternatives (tracked)	Tracked changes against original submission version dated April 2023	
F 2.4	A DD 03C	03	A muil 2022	Chantar A Cancultation		https://infractructure.planningincocctorate.gov.uk/um.content/ins/upleads/projects/MM010002/MM010002-000625
5.2.4	APP-036	<del>02</del>	April 2023	Chapter 4 Consultation		https://infrastructure.planninginspectorate.gov.uk/wp-content/ipc/uploads/projects/WW010003/WW010003-000625-5-2-4%20ES%20Volume%202%20Chapter%204%20Consultation.pdf
5.2.4		02	September 2023	Chapter 4 Consultation	Formatting updated throughout the document	
5.2.4		02	September 2023	Chapter 4 Consultation (tracked)	Tracked changes against original submission version dated April 2023	
0.1.				( Control of Control o	— — — — — — — — — — — — — — — — — — —	
<del>5.2.5</del>	APP-037	<del>02</del>	April 2023	Chapter 5 EIA Methodology		https://infrastructure.planninginspectorate.gov.uk/wp-content/ipc/uploads/projects/WW010003/WW010003-
		00	C 1 2225	Cl. 1 551AAA 1		000626-5.2.5%20ES%20Volume%202%20Chapter%205%20EIA%20Methodology.pdf
5.2.5		02	September 2023	Chapter 5 EIA Methodology	Removed reference to the Commitments Register from the chapter.	
5.2.5	455.000	02	September 2023	Chapter 5 EIA Methodology (tracked)	Tracked changes against original submission version dated April 2023	
<del>5.2.6</del>	APP-038	<del>02</del>	Card I 2005	Chapter 6 Agricultural land and soils		
5.2.6		03	September 2023	Chapter 6 Agricultural land and soils	Change to Figure references Correction to Table 2-12, Table 5-1, Table 5-2	
5.2.6		03		Chapter 6 Agricultural land and soils (tracked)	Tracked changes against original submission version dated April 2023	

5.2.7	APP-039	01	April 2023	Chapter 7 Air Quality		https://infrastructure.planninginspectorate.gov.uk/wp-content/ipc/uploads/projects/WW010003/WW010003-000628-5.2.7%20ES%20Volume%202%20Chapter%207%20Air%20Quality.pdf
<del>5.2.8</del>	APP-040	<del>02</del>	April 2023	Chapter 8 Biodiversity		https://infrastructure.planninginspectorate.gov.uk/wp-content/ipc/uploads/projects/WW010003/WW010003-000629-5.2.8%20ES%20Volume%202%20Chapter%208%20Biodiversity.pdf
5.2.8		03	April 2023	Chapter 8 Biodiversity	Figure references in paragraph 3.1.23, 4.2.94, assessment text and refrences to Bat Technical Appendix updated in line with the procedural decision comments received on 10.08.2023	
5.2.8		03	April 2023	Chapter 8 Biodiversity (tracked)	Tracked changes against original submission version dated April 2023	
5.2.9	APP-041	02	April 2023	Chapter 9 Climate resilience		https://infrastructure.planninginspectorate.gov.uk/wp-content/ipc/uploads/projects/WW010003/WW010003-000630-5.2.9%20E5%20Volume%202%20Chapter%209%20Climate%20Resilience.pdf
5.2.10	APP-042	02	April 2023	Chapter 10 Carbon		https://infrastructure.planninginspectorate.gov.uk/wp-content/ipc/uploads/projects/WW010003/WW010003-000610-5.2.10%20ES%20Volume%202%20Chapter%2010%20Carbon.pdf
5.2.11	APP-043	01	April 2023	Chapter 11 Community		https://infrastructure.planninginspectorate.gov.uk/wp-content/ipc/uploads/projects/WW010003/WW010003-000611-5-2-11%20E5%20Volume%202%20Chapter%2011%20Community-pdf
5.2.11 5.2.11		02 02	September 2023 September 2023	Chapter 11 Community Chapter 11 Community	Section 3.1 updated to reflect inconsistency in footpath reference Tracked changes against original submission version dated April 2023	
5.2.12	APP-044	02	April 2023	Chapter 12 Health		https://infrastructure.planninginspectorate.gov.uk/wp-content/ipc/uploads/projects/WW010003/WW010003- 000612-5.2.12%20E5%20Volume%202%20Chapter%2012%20Health.pdf
<del>5.2.13</del>	APP-045	<del>02</del>	April 2023	Chapter 13-Historic environment		https://infrastructure.planninginspectorate.gov.uk/wp-content/ipc/uploads/projects/WW010003/WW010003-000613-5.2.13%20ES%20Volume%202%20Chapter%2013%20Historic%20environment.pdf
5.2.13		03	September 2023	Chapter 13 Historic environment	The document has been updated to remove inconsistenies in asset referencing, sentances removed or updated on summary page, paragraphs updated in line with the Procedural	000013-5.2.13%20ES%20V0lume%202%20Chapter%2013%20Historic%20environment.pdr
5.2.13		03	September 2023	Chapter 13 Historic environment (tracked)	decision comments recieved 10.08.23.  Tracked changes against original submission version dated April 2023	
5.2.14	APP-046	01	April 2023	Chapter 14 Land quality		https://infrastructure.planninginspectorate.gov.uk/wp-content/ipc/uploads/projects/WW010003/WW010003-
5.2.14 5.2.14		02 02	September 2023 September 2023	Chapter 14 Land quality Chapter 14 Land quality (tracked)	Document updated in line with comments in Procedural Decision dated 10.08.2023  Tracked changes against original submission version dated April 2023	000614-5.2.14%20ES%20Volume%202%20Chapter%2014%20Land%20quality.pdf
5.2.14		02	September 2023	Chapter 14 Land quanty (tracked)	Tracked changes against original submission version dated April 2023	
<del>5.2.15</del>	APP-047	<del>02</del>	April 2023	Chapter 15 Landscape and visual amenity		https://infrastructure.planninginspectorate.gov.uk/wp-content/ipc/uploads/projects/WW010003/WW010003-000615-5.2.15%20ES%20Volume%202%20Chapter%2015%20Landscape%20and%20visual%20amenity.pdf
5.2.15		03	September 2023	Chapter 15 Landscape and visual amenity	The document has been updated to correct the paragraph numbering error, Table 4-1 & 4-5 updated in line with the procedural decision comments received on 10.08.23	
5.2.15		03	September 2023	Chapter 15 Landscape and visual amenity (tracked)	Tracked changes against original submission version dated April 2023	
5.2.16	APP-048	01	April 2023	Chapter 16 Material resources waste		https://infrastructure.planninginspectorate.gov.uk/wp-content/ipc/uploads/projects/WW010003/WW010003-000616-5.2.16%20ES%20Volume%202%20Chapter%2016%20Material%20Resources%20and%20Waste.pdf
5.2.17	APP-049	<del>02</del>	April 2023	Chapter 17 Noise and vibration		https://infrastructure.planninginspectorate.gov.uk/wp-content/ipc/uploads/projects/MW010003/WW010003-000617-5-2-17%20ES%20Volume%202%20Chapter%2017%20Noise%20and%20vibration.pdf
5.2.17 5.2.17		03 03	September 2023 September 2023	Chapter 17 Noise and vibration Chapter 17 Noise and vibration (tracked)	Formatting updated throughout the document Tracked changes against original submission version dated April 2023	
5.2.18	APP-050	01	April 2023	Chapter 18 Odour		https://infrastructure.planninginspectorate.gov.uk/wp-content/ipc/uploads/projects/WW010003/WW010003-
5.2.19	APP-051	02	April 2023	Chapter 19 Traffic and transport		000618-5.2.18%20ES%20Volume%202%20Chapter%2018%20Odour.pdf  https://infrastructure.planninginspectorate.gov.uk/wp-content/ipc/uploads/projects/WW010003/WW010003-000619-
<del>5.2.20</del>	APP-052	<del>02</del>	April 2023	Chapter 20 Water resources		5.2.19%20ES%20Volume%202%20Chapter%2019%20Traffic%20and%20Transport.pdf  https://infrastructure.planninginspectorate.gov.uk/wp-content/ipc/uploads/projects/WW010003/WW010003-000621-
5.2.20	AIT USE	03	September 2023	Chapter 20 Water resources	Formatting updated throughout the document	5.2.20%20ES%20Volume%202%20Chapter%2020%20Water%20resources.pdf
5.2.20		03	September 2023	Chapter 20 Water resources (tracked)	Tracked changes against original submission version dated April 2023	
5.2.21	APP-053	01	April 2023	Chapter 21 Major Accidents and Disasters		https://infrastructure.planninginspectorate.gov.uk/wp-content/ipc/uploads/projects/WW010003/WW010003-000622-5-2-21%20E5%20Volume%202%20Chapter%2021%20Major%20Accidents%20and%20Disasters.pdf
5.2.21 5.2.21		02 02	September 2023 September 2023	Chapter 21 Major Accidents and Disasters Chapter 21 Major Accidents and Disasters (tracked)	Formatting updated throughout the document Tracked changes against original submission version dated April 2023	
<del>5.2.22</del>	APP-054	<del>02</del>	April 2023	Chapter 22 Cumulative Effects		https://infrastructure.planninginspectorate.gov.uk/wp-content/ipc/uploads/projects/WW010003/WW010003-000623-5-2-22%20E5%20Volume%202%20Chapter%2022%20Cumulative%20Effects%20Assessment.pdf
5.2.22		03	September 2023	Chapter 22 Cumulative Effects	Formatting updated throughout the document	https://infrastructure.planninginspectorate.qov.uk/wp-content/ipc/uploads/projects/WW010003/WW010003-000623-5.2.22%20ES%20Volume%202%20Chapter%2022%20Cumulative%20Effects%20Assessment.pdf
5.2.22	NVIRONMENTA	03	September 2023	Chapter 22 Cumulative Effects (tracked)	Tracked changes against original submission version dated April 2023	The state of the s
	NVIKONMENTA Figures - Agricul					
6.1	APP-055	01	April 2023	Soil Associations		
6.2	APP-055 APP-055	01 01	April 2023 April 2023	Agricultural Land Classification Soil survey auger borehole locations		_
	APP-055	01	April 2023	Soil type	· · · · · · · · · · · · · · · · · · ·	
6.5	APP-055	<del>01</del>	April 2023	Subsoil Nutrient Map – Magnesium		
6.5		01	September 2023	Subsoil Nutrient Map - Magnesium	Incorrect figure was provided, correct figure now incorporate therefore version number remains the same	
6.6	APP-055	01	April 2023	Subsoil Nutrient Map - Phosphorus	Incorrect figure was provided correct figure now incorporate these feet was in a new horse	
6.6		01	September 2023	Subsoil Nutrient Map -Phosphorus	Incorrect figure was provided, correct figure now incorporate therefore version number remains the same	

PP-055 PP-055 PP-055 PP-055 PP-055 PP-055 PP-055 PP-055 PP-056 APP-056 APP-056 APP-056	01 01 01 01 01 01 01 01 01 01	April 2023 September 2023 April 2023 September 2023 April 2023 April 2023 April 2023	Topsoil Nutrient Map - Magnesium remains the Topsoil Nutrient Map - Phosphorus Incorrect fig		000641- 5.3.6%20ES%20Volume%203%20Book%20of%20Figures%20Agricultural%20Land%20and%20Soils.p
PP-055 PP-055 PP-055 PP-055 PP-055 PP-055 PP-055 PP-055 APP-056 APP-056 APP-056	01 01 01 01 01 01 01	April 2023 September 2023 April 2023	Topsoil Nutrient Map - Magnesium remains the Topsoil Nutrient Map - Phosphorus Incorrect fig	ne same	
PP-055 PP-055 PP-055 PP-055 PP-055 PP-055 PP-055 PP-055 APP-056 APP-056 APP-056	01 01 01 01 01 01	September 2023 April 2023	Topsoil Nutrient Map Phosphorus Incorrect fig		
PP-055 PP-055 PP-055 PP-055 PP-055 PP-055 PP-055 PP-055 APP-056 APP-056 APP-056	01 01 01 01 01 01	September 2023 April 2023	Incorrect fig		
PP-055 PP-055 PP-055 PP-055 PP-055 PP-055 PP-056 APP-056 APP-056	01 01 01 01 01	April 2023		figure was provided, correct figure now incorporate therefore version number	
PP-055 PP-055 PP-055 PP-055 PP-055 PP-055 PP-056 APP-056 APP-056	01 01 01 01		Topsoil Nutrient Map - Phosphorus remains the	ne same	
PP-055 PP-055 PP-055 PP-055 PP-055 ures - Air Qual APP-056 APP-056	01 01 01	April 2023	Topsoil Nutrient Map - Potassium		
PP-055 PP-055 PP-055 ures - Air Qual APP-056 APP-056	01 01	•	Land ownership		
PP-055 PP-055 ures - Air Qual APP-056 APP-056	01	April 2023	Land ownership		
PP-055 ures - Air Qua APP-056 APP-056 APP-056		April 2023	Land ownership		
APP-056 APP-056 APP-056		April 2023	Land ownership		
APP-056 APP-056 APP-056	lity	April 2023	Soil associations		
APP-056 APP-056	01	April 2023	Air Quality Monitoring Sites		
	01	April 2023	Construction dust buffers for transfer tunnel and shafts		-
APP-056	01	April 2023	Trackout dust buffers for transfer tunnel and shafts		
	01	April 2023	Construction dust buffers for FE pipeline to outfall		
APP-056	01	April 2023	Trackout dust buffers for FE pipeline to outfall		
APP-056	01	April 2023	Construction dust buffers for proposed WWTP		https://infrastructure.planninginspectorate.gov.uk/wp-content/ipc/uploads/projects/WW010003/WW010
APP-056	01	April 2023	Trackout dust buffers for proposed WWTP		000642-5.3.7%20ES%20Volume%203%20Book%20of%20Figures%20Air%20Quality.pdf
APP-056	01	April 2023	Construction dust buffers for Waterbeach pipeline		
APP-056	01	April 2023	Trackout dust buffers for Waterbeach pipeline		
					-
APP-056					-
APP-056		•			-
		prii 2025			'
	· ·				
APP-057	01	April 2023	Designations within 10 km		
APP-057	01	April 2023	ū		-
APP-057		•			
APP-057	01	April 2023			
APP-057	01	April 2023	Phase 1 habitat		
APP-057	01	April 2023	Phase 1 habitat		
APP-057	01	April 2023	Phase 1 habitat		
APP-057		April 2023	Phase 1 habitat		
		•			
		•			
APP-057	01	April 2023			
400.057	04	4 112022	Aquatics - Ditch and pond macroinvertebrate and macrophyte surveys in the		
APP-057	01	April 2023	vicinity of the proposed WWTP		
APP-057	01	April 2023	Hedgerows - Hedgerow survey		
APP-057	01	April 2023	Water voles - Scoped in Waterbodies		
APP-057		April 2023			
			ž – – – – – – – – – – – – – – – – – – –		
					-
APP-057					-
APP-057					
APP-057	01	April 2023	Birds - Kingfisher		
APP-057	01	April 2023	Birds - Red Kite		
APP-057	01	April 2023	Birds - Little ringed plover		
APP-057	01	April 2023	Birds - Long-eared owl		
APP-057	01	April 2023	Birds - Marsh Harrier		
APP-057		•			
					-
		•			-
APP-057					•
APP-057	01	April 2023	Reptiles - Survey results - Sheet 2		
APP-057	01	April 2023	Reptiles - Survey results - Sheet 3		
			Terrestrial Invertebrates - Targeted survey sites within the existing WWTP and		
APP-05/	01	April 2023	suitable areas adjacent to the proposed WWTP		
ADD 057	Ω1.	April 2022	Bats - All trees from the study area with moderate or high potential to have		
AI 1 'U3/	01	April 2023	roosting bats		
	02	September 2023	Bats - All trees from the study area with moderate or high potential to have		
APP-057	<del>01</del>	April 2023	roosting bats Updated fig Bats - Survey area for bats	igure number.	
	APP-056 APP-056 APP-056 APP-056 APP-056 APP-057	APP-056 01 APP-056 01 APP-056 01 APP-056 01 APP-056 01 APP-056 01 APP-057 01	APP-056 01 April 2023 APP-057 01 April 2023	APP-056   01	1889-056   01   April 2023   Construction dust buffers for connection shaft

0.44		00	S 1 2022		11.16	
8.41 8.42	APP-057	02 <del>01</del>	September 2023  April 2023	Bats - Survey area for bats  Bats - Confirmed roosts within survey area	Updated figure number.	
8.42	AFF-037	02	September 2023	Bats - Confirmed roosts within survey area	Updated figure number.	
8.43	APP-057	<del>01</del>	April 2023	Bats - Static detector locations		
8.43		02	September 2023	Bats - Static detector locations	Updated figure number.	
8.44 8.44	APP-057	<del>01</del> 02	April 2023 September 2023	Bats - All the trees subject to emergence and/or re-entry surveys  Bats - All the trees subject to emergence and/or re-entry surveys	Updated figure number.	
8.45	APP-057	<del>01</del>	April 2023	Bats - Route of Transect 1 and call density	opuated figure number.	
8.45		02	September 2023	Bats - Route of Transect 1 and call density	Updated figure number.	
8.46	APP-057	<del>01</del>	April 2023	Bats - Route of Transect 3 and call density		
8.46 8.47	APP-057	02 <del>01</del>	September 2023  April 2023	Bats - Route of Transect 3 and call density  Bats - Route of Transect 2 and call density	Updated figure number.	https://infrastructure.planninginspectorate.gov.uk/wp-content/ipc/uploads/projects/WW010003/WW010003-
8.47	AFT-037	02	September 2023	Bats - Route of Transect 2 and call density	Updated figure number.	000643-5.3.8%20ES%20Volume%203%20Book%20of%20Figures%20Biodiversity.pdf
8.48	APP-057	<del>01</del>	April 2023	Bats - Barbastelle and Myotis species calls recorded during all surveys		
8.48		02	September 2023	Bats - Barbastelle and Myotis species calls recorded during all surveys	Updated figure number.	
8.49 8.49	APP-057	<del>01</del> 02	April 2023 September 2023	Bats - Existing Cambridge WWTP (Transect 1) - Visit 1  Bats - Existing Cambridge WWTP (Transect 1) - Visit 1	Updated figure number.	
8.50	APP-057	<del>01</del>	April 2023	Bats - Existing Cambridge WWTP (Transect 1) - Visit 2	opuated ligare number.	
8.50		02	September 2023	Bats - Existing Cambridge WWTP (Transect 1) - Visit 2	Updated figure number.	
8.51	APP-057	<del>01</del>	April 2023	Bats - Existing Cambridge WWTP (Transect 1) - Visit 3		
8.51 8.52	APP-057	02 <del>01</del>	September 2023 April 2023	Bats - Existing Cambridge WWTP (Transect 1) - Visit 3  Bats - Existing Cambridge WWTP (Transect 1) - Visits combined	Updated figure number.	
8.52	AFT-037	02	September 2023	Bats - Existing Cambridge WWTP (Transect 1) - Visits combined	Updated figure number.	
<del>8.53</del>	APP-057	<del>01</del>	April 2023	Bats - Proposed Development (Transect 2) - Visit 1		
8.53		02	September 2023	Bats - Proposed Development (Transect 2) - Visit 1	Updated figure number.	
8.54 8.54	APP-057	<del>01</del> 02	April 2023 September 2023	Bats - Proposed Development (Transect 2) - Visit 2 Bats - Proposed Development (Transect 2) - Visit 2	Updated figure number.	
8.55	APP-057	02 <del>01</del>	April 2023	Bats - Proposed Development (Transect 2) - Visit 2	opuateu figure fluffiber.	
8.55		02	September 2023	Bats - Proposed Development (Transect 2) - Visit 3	Updated figure number.	
8.56	APP-057	01	April 2023	Bats - Proposed Development (Transect 2) - Visits combined		
8.56 8.57	APP-057	02 <del>01</del>	September 2023 April 2023	Bats - Proposed Development (Transect 2) - Visits combined	Updated figure number.	
8.57	APP-037	02	September 2023	Bats - PRoW, G040 and R037 (Transect 3) - Visit 1 Bats - PRoW, G040 and R037 (Transect 3) - Visit 1	Updated figure number.	
8.58	APP-057	01	April 2023	Bats - PRoW, G040 and R037 (Transect 3) - Visit 2		
8.58		02	September 2023	Bats - PRoW, G040 and R037 (Transect 3) - Visit 2	Updated figure number.	
8.59	APP-057	<del>01</del> 02	April 2023	Bats - PRoW, G040 and R037 (Transect 3) - Visit 3	Hadatad figura numbar	
8.59 8.60	APP-057	02 <del>01</del>	September 2023 April 2023	Bats - PRoW, G040 and R037 (Transect 3) - Visit 3  Bats - PRoW, G040 and R037 (Transect 3) - Visits combined	Updated figure number.	
8.60		02	September 2023	Bats - PRoW, G040 and R037 (Transect 3) - Visits combined	Updated figure number.	
8.61	APP-057	01	April 2023	Bats - Waterbeach pipeline transect data from June - north transect		
8.61 8.62	APP-057	02 <del>01</del>	September 2023	Bats - Waterbeach pipeline transect data from June - north transect	Updated figure number.	
8.62	AFF-037	02	April 2023 September 2023	Bats - Waterbeach pipeline transect data from July - north transect  Bats - Waterbeach pipeline transect data from July - north transect	Updated figure number.	
8.63	APP-057	<del>01</del>	April 2023	Bats - Waterbeach pipeline transect data from August - north transect		
8.63		02	September 2023	Bats - Waterbeach pipeline transect data from August - north transect	Updated figure number.	
8.64 8.64	APP-057	<del>01</del> 02	April 2023 September 2023	Bats - Waterbeach pipeline north transect data - combined visits  Bats - Waterbeach pipeline north transect data - combined visits	Updated figure number.	
8.65	APP-057	<del>01</del>	April 2023	Bats - Waterbeach pipeline transect data from June - middle transect	opuated ligare number.	
8.65		02	September 2023	Bats - Waterbeach pipeline transect data from June - middle transect	Updated figure number.	
8.66	APP-057	01	April 2023	Bats - Waterbeach pipeline transect data from August - middle transect		
8.66 8.67	APP-057	02 <del>01</del>	September 2023 April 2023	Bats - Waterbeach pipeline transect data from August - middle transect  Bats - Waterbeach pipeline middle transect data - combined visits	Updated figure number.	
8.67	Arr-037	02	September 2023	Bats - Waterbeach pipeline middle transect data - combined visits	Updated figure number.	
8.68	APP-057	<del>01</del>	April 2023	Bats - Waterbeach pipeline transect data from June - South transect		
8.68		02	September 2023	Bats - Waterbeach pipeline transect data from June - South transect	Updated figure number.	
8.69 8.69	APP-057	<del>01</del> 02	April 2023 September 2023	Bats - Waterbeach pipeline transect data from August - South transect Bats - Waterbeach pipeline transect data from August - South transect	Updated figure number.	
8.69 8.70	APP-057	02 <del>01</del>	April 2023	Bats - Waterbeach pipeline south transect data from August - South transect  Bats - Waterbeach pipeline south transect data - combined visits	Opudica ligure number.	
8.70		02	September 2023	Bats - Waterbeach pipeline south transect data - combined visits	Updated figure number.	
8.71	APP-057	<del>01</del>	April 2023	Badgers - Badger evidence - Main site		
8.71 <del>8.72</del>	APP-057	02 <del>01</del>	September 2023 April 2023	Badgers - Badger evidence - Main site  Badgers - Badger evidence - Waterbeach	Updated figure number.	
8.72	AFF-057	02	September 2023	Badgers - Badger evidence - Waterbeach	Updated figure number.	
8.73	APP-057	01	April 2023	Badgers - Badger sett locations		
8.73		02	September 2023	Badgers - Badger sett locations	Updated figure number.	
8.74 8.75	APP-057 APP-057	01 01	April 2023 April 2023	Otters - Scoped in waterbodies Otters - Scoped out waterbodies		_
8.76	APP-057	01	April 2023	Otter - field signs		-
8.77	APP-057	01	April 2023	NVC - NVC communities		
8.78	APP-057	01	April 2023	NVC - NVC rare species		
8.79 8.80	APP-057 APP-057	01 01	April 2023 April 2023	Great Crested Newts - HSI category  Great Crested Newts - eDNA results		-
5.3.11 Book of		nunity	April 2023	OLEGE CLESTER MEMES - EDIAM LESRIES		
11.1	APP-058	01	April 2023	Community Study Area		
11.2	APP-058	01	April 2023	Proportion of Population aged under 16		
11.3 11.4	APP-058 APP-058	01 01	April 2023 April 2023	Proportion of Population aged 16 to 24 Proportion of Population aged 16 to 64		-
11.4	AFF-030	O1	April 2023	י יסףטינוטוו טו י טףטומנוטוו מקבע 10 נט טיי	T. Control of the con	

11.5	APP-058	01	April 2023	Proportion of Population aged 65 and over		
11.6	APP-058	01	April 2023	Index of Multiple Deprivation		https://infrastructure.planninginspectorate.gov.uk/wp-content/ipc/uploads/projects/WW010003/WW010003-000631-5.3.11%20ES%20Volume%203%20Book%20of%20Figures%20Community.pdf
11.7 11.8	APP-058 APP-058	01 01	April 2023	Residential Properties		000031-3.3.117/020E37/020V0lulile/02037/020B00K7/020017/020111gules/020C0Hillituliity.pul
11.9	APP-058	01	April 2023 April 2023	Businesses Community Facilities		
11.10	APP-058	01	April 2023	Open Space and recreational areas		
11.11	APP-058	<del>01</del>	April 2023	Public Rights of Way		
11.11		02	September 2023	Public Rights of Way	The presentation of the figure has been revised to make it clearer.	
5.3.12 Book of	Figures - Healt	h				
12.1	APP-059	01	April 2023	Health study area		
12.2	APP-059	01	April 2023	Proportion of population aged under 16 years		
12.3	APP-059	01	April 2023	Proportion of population aged 16 to 24 years		https://infrastructure.planninginspectorate.gov.uk/wp-content/ipc/uploads/projects/WW010003/WW010003-
12.4	APP-059	01	April 2023	Proportion of population aged 16 to 64 years		000632-5.3.12%20ES%20Volume%203%20Book%20of%20Figures%20Health.pdf
12.5	APP-059	01	April 2023	Proportion of population aged 65 years and over		
12.6 12.7	APP-059 APP-059	01 01	April 2023 April 2023	Income deprivation  Proportion of population living with a long-term health problem or disability		_
	Figures - Histor			Proportion of population living with a long-term health problem of disability		
<del>13.1</del>	APP-060	<del>01</del>	April 2023	Built Heritage (1)		
13.1		02	September 2023	Built Heritage (1)	Key updated to be consistent with other Built Heritage figures	
13.2	APP-060	01	April 2023	Built Heritage (2)		
13.3	APP-060	01	April 2023	Built Heritage (3)		
13.4	APP-060	01	April 2023	Built Heritage (4)		
13.5	APP-060	01	April 2023	Built Heritage (5)		
13.6	APP-060	01	April 2023	Built Heritage (6)		
13.7	APP-060	01	April 2023	Conservation Areas		https://infrastructure.planninginspectorate.gov.uk/wp-content/ipc/uploads/projects/WW010003/WW010003-
13.8	APP-060	01	April 2023	Nearest RPGs		000633-5.3.13%20ES%20Volume%203%20Book%20of%20Figures%20Historic%20Environment.pdf
<del>13.9</del>	APP-060	<del>01</del> 02	April 2023	Scheduled Monuments Scheduled Monuments	Figure updated to show the Scheme Order Limits	
13.9 13.10	APP-060	02	September 2023 April 2023	Non-Designated Archaeology 1	Figure updated to show the scheme Order Limits	
13.11	APP-060	01	April 2023	Non-Designated Archaeology 2		-
13.12	APP-060	01	April 2023	Non-Designated Archaeology 3		
13.13	APP-060	01	April 2023	Non-Designated Archaeology 4		
13.14	APP-060	01	April 2023	Non-Designated Archaeology 5		
13.15	APP-060	01	April 2023	Non-Designated Archaeology 6		
5.3.14 Book of	Figures - Land	Quality				
14.1	APP-061	01	April 2023	Contaminated Land		
14.2	APP-061	01	April 2023	Mineral Safeguarding Area		
14.3	APP-061	01	April 2023	Exploratory Boreholes Location Plan		https://infrastructure.planninginspectorate.gov.uk/wp-content/ipc/uploads/projects/WW010003/WW010003-
14.4	APP-061	01	April 2023	Exploratory Boreholes Locations		000634-5.3.14%20ES%20Volume%203%20Book%20of%20Figures%20Land%20Quality.pdf
14.5	APP-061	01	April 2023	Exploratory Boreholes Locations		
14.6 14.7	APP-061 APP-061	01 01	April 2023 April 2023	Exploratory Boreholes Locations Exploratory Boreholes Locations		-
5.3.15 Book of			•	Exploratory Borelloles Locations		
15.1	APP-062	01	April 2023	ZTV Year 1 35K		
15.2	APP-062	01	April 2023	ZTV Year 15 35K		
15.3	APP-062	01	April 2023	Landscape Designations 35K		https://infrastructure.planninginspectorate.gov.uk/wp-content/ipc/uploads/projects/WW010003/WW010003-
15.4	APP-062	01	April 2023	Topography Study Area 35K		000635-
15.5	APP-062	01	April 2023	Landscape Character 35K		5.3.15%20ES%20Volume%203%20Book%20of%20Figures%20Landscape%20and%20Visual%20Amenity.p
<del>15.6</del>	APP-062	01	April 2023	<del>Viewpoints Locations 35K</del>		<u>d</u>
15.6		01	April 2023	Viewpoints Locations 35K	Labels on Photographs of viewpoint (VP) 2, VP 16 and VP41 updated in line with comments in	
			•	Temponia zodatono ost	procedural decision dated 10.08.2023	
5.3.16 Book of	Figures - Mate	rial Resource	and Waste			https://infrastructure.planninginspectorate.gov.uk/wp-content/ipc/uploads/projects/WW010003/WW010003-
						000636-
	APP-063	01	April 2023	Permitted Landfill		5.3.16%20ES%20Volume%203%20Book%20of%20Figures%20Material%20Resources%20and%20Waste.p
16.1	Figures N.					<u>  dt                                   </u>
	Figures - Noise			Decommissioning Noise Assessment Legations		
17.1 17.2	APP-064 APP-064	01 01	April 2023 April 2023	Decommissioning Noise Assessment Locations  Noise & Vibration Recentors		
17.2	APP-064 APP-064	01	April 2023 April 2023	Noise & Vibration Receptors  Baseline Noise Survey		https://infrastructure.planninginspectorate.gov.uk/wp-content/ipc/uploads/projects/WW010003/WW010003-000637-
17.4	APP-064 APP-064	01	April 2023	Operational Noise Assessment		5.3.17%20ES%20Volume%203%20Book%20of%20Figures%20Noise%20and%20Vibration%20Figures.pdf
17.5	APP-064	01	April 2023	Operation Noise Results		-
5.3.18 Book of		r				
18.1	APP-065	01	April 2023	Odour Contours		https://infrastructure.planninginspectorate.gov.uk/wp-content/ipc/uploads/projects/WW010003/WW010003-
18.2	APP-065	01	April 2023	Odour Receptors		000638-5.3.18%20ES%20Volume%203%20Book%20of%20Figures%20Odour%20Figures.pdf
5.3.19 Book of	Figures - Traffi	c and Transpo	ort			
19.1	APP-066	01	April 2023	Public Rights of Way		
19.2	APP-066	01	April 2023	Construction Route and Access Points		https://infrastructure.planninginspectorate.gov.uk/wp-content/ipc/uploads/projects/WW010003/WW010003-
19.3	APP-066	01	April 2023	Traffic Count Locations December 2021		000639-5.3.19%20ES%20Volume%203%20Book%20of%20Figures%20Traffic%20and%20Transport.pdf
19.4	APP-066	01	April 2023	Traffic Count Locations May 2022		
5.3.20 Book of		r Resources	A: 1 2022	Historians		
20.1	APP-067	01	April 2023	Hydrology		https://infrastructure.planningingnestarate
20.2	APP-067 APP-067	01 01	April 2023 April 2023	Hydrogeology  Cross Section		https://infrastructure.planninginspectorate.gov.uk/wp-content/ipc/uploads/projects/WW010003/WW010003-000640-5.3.20%20ES%20Volume%203%20Book%20of%20Figures%20Water%20Resources.pdf
20.4	APP-067 APP-067	01	April 2023 April 2023	Monitoring boreholes		
			T - APPENDICES			
	nvironmental S					

5.4.8.1	APP-086	02	April 2023	Aquatic Baseline Technical Appendices		5.4.8.1%20ES%20Volume%204%20Chapter%208%20Appendix%208.1%20Aquatic%20Technical%20Appendices.pdf
			A :1.2022	Acception Tables 14		https://infrastructure.planninginspectorate.gov.uk/wp-content/ipc/uploads/projects/WW010003/WW010003- 000716-
	Chapter 8 Biodiv		September 2023	Dispersion Model Results (tracked)	Tracked Changes against Original Submission Version dated April 2023	
5.4.7.2 5.4.7.2		02 02	September 2023 September 2023	Dispersion Model Results	Header updated Tracked changes against original submission version dated April 2023	
<del>5.4.7.2</del>	APP-085	<del>01</del>	April 2023	Dispersion Model Results		https://infrastructure.planninginspectorate.gov.uk/wp-content/ipc/uploads/projects/WW010003/WW010003-000715-5-4-7-2%20E5%20Volume%204%20Chapter%207%20Appendix%207.2%20Dispersion%20Model%20Results.pdf
5.4.7.1	APP-084	01	April 2023	Air Quality Assessment Methods		000714- 5.4.7.1%20ES%20Volume%204%20Chapter%207%20Appendix%207.1%20Air%20Quality%20Assessment% 20Method.pdf
Appendices -	Chapter 7։ Air Qւ	uality				https://infrastructure.planninginspectorate.gov.uk/wp-content/ipc/uploads/projects/WW010003/WW010003-
5.4.6.3 5.4.6.3		02 02	September 2023 September 2023	Outline Soil Management Plan Outline Soil Management Plan (tracked)	Header updated Tracked changes against original submission version dated April 2023	
<del>5.4.6.3</del>	APP-083	01	April 2023	Outline Soil Management Plan	Hoodeywadeted	https://infrastructure.planninginspectorate.gov.uk/wp-content/ipc/uploads/projects/WW010003/WW010003-000713 5-4-6-3%20E5%20Volume%204%20Chapter%206%20Appendix%206-3%20Outline%20Soil%20Management%20Plan-p df
5.4.6.2	APP-082	01	April 2023	Agricultural Impact Assessment (AIA)		5.4.6.2%20ES%20Volume%204%20Chapter%206%20Appendix%206.2%20Agricultural%20Impact%20Asse
5.4.6.1	ADD 0	02	September 2023	Baseline Agricultural land classification (tracked)	Tracked changes against original submission version dated April 2023	https://infrastructure.planninginspectorate.gov.uk/wp-content/ipc/uploads/projects/WW010003/WW010003-000712-
5.4.6.1		02	September 2023	Baseline Agricultural land classification	Header updated	<del>cation.pdf</del>
5.4.6.1	APP-081	<del>01</del>	April 2023	Baseline Agricultural land classification		https://infrastructure.planninginspectorate.gov.uk/wp-content/ipc/uploads/projects/WW010003/WW010003-0007115.4.6.1%20ES%20Volume%204%20Chapter%206%20Appendix%206.1%20Baseline%20Agricultural%20land%20classifi
Appendices -	Chapter 6: Agricu	ıltural land a	nd soils Appendices			1007 10-3-4-42 /02015 /020 Volume /0204 /0200 righter /0204 /020Apperiorx/0204.2/0203coping/020Report.pdf
5.4.4.2	APP-080	01	31 January 2023	Scoping Report		https://infrastructure.planninginspectorate.gov.uk/wp-content/ipc/uploads/projects/WW010003/WW010003-000710-5.4.4.2%20ES%20Volume%204%20Chapter%204%20Appendix%204.2%20Scoping%20Report.pdf
5.4.4.1	APP-079	01	31 January 2023	Scoping Opinion		https://infrastructure.planninginspectorate.gov.uk/wp-content/ipc/uploads/projects/WW010003/WW010003-000709-5.4.4.1%20ES%20Volume%204%20Chapter%204%20Appendix%204.1%20Scoping%20Opinion.pdf
Appendi <u>ces - </u>	Chapter 4: Consu	ıltation				n%20Report%20%E2%80%93%20Final%20Site%20Selection.pdf
5.4.3.5	APP-078	01	April 2023	Stage 4 Site Selection Report - Final Site Selection		n%20Report%20%E2%80%93%20Fine%20Screening.pdf https://infrastructure.planninginspectorate.gov.uk/wp-content/ipc/uploads/projects/WW010003/WW010003- 0007708- 5.4.3.5%20ES%20Volume%204%20Chapter%203%20Appendix%203.5%20Stage%204%20Site%20Selectio
5.4.3.4	APP-077	01	April 2023	Stage 3 Site Selection Report - Fine Screening		https://infrastructure.planninginspectorate.gov.uk/wp-content/ipc/uploads/projects/WW010003/WW010003-000707-5.4.3.4%20ES%20Volume%204%20Chapter%203%20Appendix%203.4%20Stage%203%20Site%20Selectio
5.4.3.3	APP-076	01	April 2023	Stage 2 Site Selection Report - Coarse Screening		https://infrastructure.planninginspectorate.gov.uk/wp-content/ipc/uploads/projects/WW010003/WW010003-000706- 5.4.3.3%20ES%20Volume%204%20Chapter%203%20Appendix%203.3%20Stage%202%20Site%20Selection%20Report%20-%20Coarse%20Screening.pdf
5.4.3.2	APP-075	01	April 2023	Stage 2 Site Selection Report - Initial Site Selection		https://infrastructure.planninginspectorate.gov.uk/wp-content/ipc/uploads/projects/WW010003/WW010003-000705- 5.4.3.2%20ES%20Volume%204%20Chapter%203%20Appendix%203.2%20Stage%201%20Site%20Selection%20Report%20%E2%80%93%20Initial%20Site%20Selection.pdf
5.4.3.1	APP-074	01	April 2023	Initial Options Appraisal		https://infrastructure.planninginspectorate.gov.uk/wp-content/ipc/uploads/projects/WW010003/WW010003-000704-5.4.3.1%20ES%20Volume%204%20Chapter%203%20Appendix%203.1%20Initial%20Options%20Appraisal.pdf
5.4.2.7 Appendices -	Chapter 3: Site So	01 election and	September 2023 Alternatives	draft Construction Environmental Management Plan		
5.4.2.6 5.4.2.6		02 02	September 2023 September 2023	Mitigation Tracker Mitigation Tracker (tracked)	Table 2-1 has been updated to ensure that the table is searchable Tracked changes against original submission version dated April 2023	5.4.2.6%20ES%20Volume%204%20Chapter%202%20Appendix%202.6%20Mitigation%20Register.pdf
<del>5.4.2.6</del>	APP-073	<del>01</del>	April 2023	Mitigation Tracker		pdf  https://infrastructure.planninginspectorate.gov.uk/wp-content/ipc/uploads/projects/WW010003/WW010003-000690
5.4.2.4	APP-072	02	September 2023 April 2023	Outline Commissioning Plan (tracked)  Lighting Design Strategy	Tracked changes against original submission version dated April 2023	https://infrastructure.planninginspectorate.gov.uk/wp-content/ipc/uploads/projects/WW010003/WW010003-000689-5.4.2.5%20ES%20Volume%204%20Chapter%202%20Appendix%202.5%20Lighting%20Design%20Strategy.
5.4.2.4		02	September 2023	Outline Commissioning Plan Outline Commissioning Plan (tracked)	Header and Introduction updated  Tracked changes against original submission version dated April 2022	5.4.2.4%20E5%20Volume%204%20Chapter%202%20Appendix%202.4%20Outline%20Commissioning%20Plan.pdf
5.4.2.3 5.4.2.4	APP-071	03 <del>01</del>	September 2023  April 2023	Outline Decommissioning Plan (tracked)  Outline Commissioning Plan-	Tracked changes against original submission version dated April 2023	https://infrastructure.planninginspectorate.gov.uk/wp-content/ipc/uploads/projects/WW010003/WW010003-00068
5.4.2.3		03 03	September 2023	Outline Decommissioning Plan	Header and Introduction updated	5.4.2.3%20E5%20Volume%204%20Chapter%202%20Appendix%202.3%20Outline%20Decommissioning%20Plan.pdf
<del>5.4.2.3</del>	APP-070	<del>02</del>	April 2023	Outline Decommissioning Plan		OPractice%20Part%20B.pdf  https://infrastructure.planninginspectorate.gov.uk/wp-content/ipc/uploads/projects/WW010003/WW010003-00068
5.4.2.2	APP-069	02	April 2023	Code of Construction Practice Part B		OPractice%20Part%20A.pdf https://infrastructure.planninginspectorate.gov.uk/wp-content/ipc/uploads/projects/WW010003/WW010003- 000686- 5.4.2.2%20ES%20Volume%204%20Chapter%202%20Appendix%202.2%20Code%20of%20Construction%2
5.4.2.1	APP-068	02	April 2023	Code of Construction Practice Part A		https://infrastructure.planninginspectorate.gov.uk/wp-content/ipc/uploads/projects/WW010003/WW010003-000685-5.4.2.1%20ES%20Volume%204%20Chapter%202%20Appendix%202.1%20Code%20of%20Construction%2

				T. C.		https://infractrueture.planningingnoctorate.gov.uk/wp.content/inc/upleade/projects/MMM10002/MMM010002
5.4.8.2	APP-087	02	April 2023	Hedgerows Baseline Technical Appendix		https://infrastructure.planninginspectorate.gov.uk/wp-content/ipc/uploads/projects/WW010003/WW010003-000727-5-4.8.2%20ES%20Volume%204%20Chapter%208%20Appendix%208.2%20Hedgerow%20Baseline%20Technical%20Appendix.pdf
5.4.8.3	APP-088	02	April 2023	Water Vole Baseline Technical Appendix		https://infrastructure.planninginspectorate.gov.uk/wp-content/ipc/uploads/projects/WW010003/WW010003-000731-5.4.8.3%20ES%20Volume%204%20Chapter%208%20Appendix%208.3%20Water%20Vole%20Technical%2
						OAppendix.pdf https://infrastructure.planninginspectorate.gov.uk/wp-content/ipc/uploads/projects/WW010003/WW010003-000732-
5.4.8.4	APP-089	01	April 2023	Ornithology Baseline Technical Appendix Confidential		5.4.8.4%20ES%20Volume%204%20Chapter%208%20Appendix%208.4%20Ornithology%20Baseline%20Tec hnical%20Appendix%20CONFIDENTIAL.pdf
5.4.8.5	APP-090	02	April 2023	Reptiles Baseline Technical Appendix		https://infrastructure.planninginspectorate.gov.uk/wp-content/ipc/uploads/projects/WW010003/WW010003-000733-5.4.8.5%20ES%20Volume%204%20Chapter%208%20Appendix%208.5%20Reptile%20Baseline%20Technic al%20Appendix.pdf
5.4.8.6	APP-091	02	April 2023	Terrestrial Invertebrates Baseline Technical Appendix		https://infrastructure.planninginspectorate.gov.uk/wp-content/ipc/uploads/projects/WW010003/WW010003-000734-5.4.8.6%20ES%20Volume%204%20Chapter%208%20Appendix%208.6%20Terrestrial%20Invertebrates%20Baseline%20Technical%20Appendix.pdf
5.4.8.7	APP-092	02	April 2023	Bats Baseline Technical Appendix		https://infrastructure.planninginspectorate.gov.uk/wp-content/ipc/uploads/projects/WW010003/WW010003-000735-5.4.8.7%20ES%20Volume%204%20Chapter%208%20Appendix%208.7%20Bat%20Technical%20Appendix.
5.4.8.8	APP-093	01	April 2023	Badgers Baseline Technical Appendix Confidential		https://infrastructure.planninginspectorate.gov.uk/wp-content/ipc/uploads/projects/WW010003/WW010003-000736-5.4.8.8%20ES%20Volume%204%20Chapter%208%20Appendix%208.8%20Badger%20Technical%20Appen
5.4.8.9	APP-094	02	April 2023	Otter Baseline Technical Appendix		dix%20CONFIDENTIAL.pdf https://infrastructure.planninginspectorate.gov.uk/wp-content/ipc/uploads/projects/WW010003/WW010003-000737- 5.4.8.9%20ES%20Volume%204%20Chapter%208%20Appendix%208.9%20Otter%20Baseline%20Technical
5.4.8.10	APP-095	02	April 2023	National Vegetation Classification (NVC) Baseline Technical Appendix		%20Appendix.pdf  https://infrastructure.planninginspectorate.gov.uk/wp-content/ipc/uploads/projects/WW010003/WW010003-000717-
						5.4.8.10%20ES%20Volume%204%20Chapter%208%20Appendix%208.10%20NVC%20Baseline%20Technic al%20Appendix.pdf  https://infrastructure.planninginspectorate.gov.uk/wp-content/ipc/uploads/projects/WW010003/WW010003-
5.4.8.11	APP-096	02	April 2023	Great Crested Newts Baseline Technical Appendix		000718- 5.4.8.11%20ES%20Volume%204%20Chapter%208%20Appendix%208.11%20Great%20Crested%20Newt% 20Baseline%20Technical%20Appendix.pdf
5.4.8.12	APP-097	01	April 2023	Baseline Survey Tech Note		https://infrastructure.planninginspectorate.gov.uk/wp-content/ipc/uploads/projects/WW010003/WW010003-000719-5-4.8.12%20ES%20Volume%204%20Chapter%208%20Appendix%208.12%20Baseline%20Surveys%20Tec h%20Note.pdf
5.4.8.13	APP 098	<del>02</del>	April 2023	Biodiversity Net Gain (BNG) Report		https://infrastructure.planninginspectorate.gov.uk/wp-content/ipc/uploads/projects/WW010003/WW010003-000720-5-4-8-13%20ES%20Volume%204%20Chapter%208%20Appendix%208.13%20BNG%20Assesment%20Report.pdf
5.4.8.13 5.4.8.13		03 03	September 2023 September 2023	Biodiversity Net Gain (BNG) Report Biodiversity Net Gain (BNG) Report (tracked)	Formatting updated throughout the document Tracked changes against original submission version dated April 2023	
<del>5.4.8.14</del>	APP-099	<del>01</del>	April 2023	Landscape, Ecological and Recreational Management Plan (LERMP)		https://infrastructure.planninginspectorate.gov.uk/wp-content/ipc/uploads/projects/WW010003/WW010003-000721-5.4.8.14%20ES%20Volume%204%20Chapter%208%20Appendix%208.14%20Landscape,%20Ecological%20and%20Recreational%20Management%20Plan.pdf
5.4.8.14	APP-099	02	September 2023	Landscape, Ecological and Recreational Management Plan (LERMP)	Table 4.2 updated to include the aims, objective and activities, Figures 3.7 and 3.13 replaced	
5.4.8.14	APP-099	02	·	Landscape, Ecological and Recreational Management Plan (LERMP) (tracked)	with higher resolution versions.  Tracked changes against original submission version dated April 2023	
5.4.8.15	APP-100	01	April 2023	Habitats Regulations Assessment Screening Report		https://infrastructure.planninginspectorate.gov.uk/wp-content/ipc/uploads/projects/WW010003/WW010003-000722-5.4.8.15%20ES%20Volume%204%20Chapter%208%20Appendix%208.15%20HRA%20Screening%20Repor
5.4.8.15		02	September 2023	Habitats Regulations Assessment Screening Report	Clearer narrative included around assessment sites, formatting updated	t.pdf
5.4.8.15		02	September 2023	Habitats Regulations Assessment Screening Report (tracked)	Tracked changes against original submission version dated April 2023	
F 4.0.15						
<del>5.4.8.16</del>	APP-101	<del>02</del>	April 2023	Habitats Regulations Assessment Report		https://infrastructure.planninginspectorate.gov.uk/wp-content/ipc/uploads/projects/WW010003/WW010003-000723-5-4.8.16%20ES%20Volume%204%20Chapter%208%20Appendix%208.16%20Habitats%20Regulations%20Assessment%20Report.pdf
5.4.8.16 5.4.8.16 5.4.8.16	APP-101	03	September 2023	Habitats Regulations Assessment Report	Paragraph added to the Executive Summary Tracked changes against original submission version dated April 2023	5.4.8.16%20ES%20Volume%204%20Chapter%208%20Appendix%208.16%20Habitats%20Regulations%20Assessment
5.4.8.16	APP-101 APP-102		·		Paragraph added to the Executive Summary Tracked changes against original submission version dated April 2023	5.4.8.16%20ES%20Volume%204%20Chapter%208%20Appendix%208.16%20Habitats%20Regulations%20Assessment %20Report.pdf  https://infrastructure.planninginspectorate.gov.uk/wp-content/ipc/uploads/projects/WW010003/WW010003-000724-5.4.8.17%20ES%20Volume%204%20Chapter%208%20Appendix%208.17%20Proposed%20Waste%20Water%20Treat
5.4.8.16 5.4.8.16		03 03	September 2023 September 2023	Habitats Regulations Assessment Report Habitats Regulations Assessment Report (tracked)		5.4.8.16%20ES%20Volume%204%20Chapter%208%20Appendix%208.16%20Habitats%20Regulations%20Assessment %20Report.pdf  https://infrastructure.planninginspectorate.gov.uk/wp-content/ipc/uploads/projects/WW010003/WW010003-000724-5.4.8.17%20ES%20Volume%204%20Chapter%208%20Appendix%208.17%20Proposed%20Waste%20Water%20Treatment%20Plant%20Arboricultural%20Impact%20Assessment%20.pdf https://infrastructure.planninginspectorate.gov.uk/wp-content/ipc/uploads/projects/WW010003/WW010003-000725-5.4.8.18%20ES%20Volume%204%20Chapter%208%20Appendix%208.18%20Wildlife%20Hazard%20Manag
5.4.8.16 5.4.8.16 5.4.8.17	APP-102	03 03 01	September 2023 September 2023 April 2023	Habitats Regulations Assessment Report Habitats Regulations Assessment Report (tracked)  Proposed WWTP Arboricultural Impact Assessment		https://infrastructure.planninginspectorate.gov.uk/wp-content/ipc/uploads/projects/WW010003/WW010003-000724-5.4.8.17%20ES%20Volume%204%20Chapter%208%20Appendix%208.17%20Proposed%20Waste%20Water%20Treat ment%20Plant%20Arboricultural%20Impact%20Assessment%20.pdf https://infrastructure.planninginspectorate.gov.uk/wp-content/ipc/uploads/projects/WW010003/WW010003-000725-5.4.8.18%20ES%20Volume%204%20Chapter%208%20Appendix%208.18%20Wildlife%20Hazard%20Manaq ement%20Plan.pdf https://infrastructure.planninginspectorate.gov.uk/wp-content/ipc/uploads/projects/WW010003/WW010003-000725-5.4.8.18%20ES%20Volume%204%20Chapter%208%20Appendix%208.18%20Wildlife%20Hazard%20Manaq ement%20Plan.pdf https://infrastructure.planninginspectorate.gov.uk/wp-content/ipc/uploads/projects/WW010003/WW010003-000726-5.4.8.19%20ES%20Volume%204%20Chapter%208%20Appendix%208.19%20Waterbeach%20Pipeline%20A
5.4.8.16 5.4.8.17 5.4.8.18	APP-102 APP-103	03 03 01	September 2023 September 2023 April 2023 April 2023	Habitats Regulations Assessment Report Habitats Regulations Assessment Report (tracked)  Proposed WWTP Arboricultural Impact Assessment  Wildlife Hazard Management Plan  Waterbeach Pipeline Arboricultural Impact Assessment		https://infrastructure.planninginspectorate.gov.uk/wp-content/ipc/uploads/projects/WW010003/WW010003-000724-5.4.8.17%20ES%20Volume%204%20Chapter%208%20Appendix%208.17%20Proposed%20Waste%20Water%20Treat ment%20Plant%20Arboricultural%20Impact%20Assessment%20.pdf https://infrastructure.planninginspectorate.gov.uk/wp-content/ipc/uploads/projects/WW010003/WW010003-000725-5.4.8.18%20ES%20Volume%204%20Chapter%208%20Appendix%208.18%20Wildlife%20Hazard%20Manaq ement%20Plan.pdf https://infrastructure.planninginspectorate.gov.uk/wp-content/ipc/uploads/projects/WW010003/WW010003-000725-5.4.8.18%20ES%20Volume%204%20Chapter%208%20Appendix%208.18%20Wildlife%20Hazard%20Manaq ement%20Plan.pdf https://infrastructure.planninginspectorate.gov.uk/wp-content/ipc/uploads/projects/WW010003/WW010003-000726-5.4.8.19%20ES%20Volume%204%20Chapter%208%20Appendix%208.19%20Waterbeach%20Pipeline%20A rboricultural%20Impact%20Assessment.pdf https://infrastructure.planninginspectorate.gov.uk/wp-content/ipc/uploads/projects/WW010003/WW010003-000728-5.4.8.20%20ES%20Volume%204%20Appendix%208.20%20Bat%20Natural%20England%20Ghost%20Licen
5.4.8.16 5.4.8.17 5.4.8.18 5.4.8.19	APP-102 APP-103 APP-104	03 03 01 02	September 2023 September 2023 April 2023 April 2023 April 2023	Habitats Regulations Assessment Report Habitats Regulations Assessment Report (tracked)  Proposed WWTP Arboricultural Impact Assessment  Wildlife Hazard Management Plan		https://infrastructure.planninginspectorate.gov.uk/wp-content/ipc/uploads/projects/WW010003/WW010003-000724-5.4.8.17%20E5%20Volume%204%20Chapter%208%20Appendix%208.17%20Proposed%20Waste%20Water%20Treat ment%20Plant%20Arboricultural%20Impact%20Assessment%20.pdf https://infrastructure.planninginspectorate.gov.uk/wp-content/ipc/uploads/projects/WW010003/WW010003-000725-5.4.8.18%20ES%20Volume%204%20Chapter%208%20Appendix%208.18%20Wildlife%20Hazard%20Manaq ement%20Plan.pdf https://infrastructure.planninginspectorate.gov.uk/wp-content/ipc/uploads/projects/WW010003/WW010003-000726-5.4.8.19%20ES%20Volume%204%20Chapter%208%20Appendix%208.19%20Waterbeach%20Pipeline%20Arboricultural%20Impact%20Assessment.pdf https://infrastructure.planninginspectorate.gov.uk/wp-content/ipc/uploads/projects/WW010003/WW010003-000728-5.4.8.20%20ES%20Volume%204%20Chapter%208%20Appendix%208.19%20Waterbeach%20Pipeline%20Arboricultural%20Impact%20Assessment.pdf https://infrastructure.planninginspectorate.gov.uk/wp-content/ipc/uploads/projects/WW010003/WW010003-000728-5.4.8.20%20ES%20Volume%204%20Appendix%208.20%20Bat%20Natural%20England%20Ghost%20Licence%20Method%20Statement.pdf https://infrastructure.planninginspectorate.gov.uk/wp-content/ipc/uploads/projects/WW010003/WW010003-https://infrastructure.planninginspectorate.gov.uk/wp-content/ipc/uploads/projects/WW010003/WW010003-https://infrastructure.planninginspectorate.gov.uk/wp-content/ipc/uploads/projects/WW010003/WW010003-https://infrastructure.planninginspectorate.gov.uk/wp-content/ipc/uploads/projects/WW010003/WW010003-
5.4.8.16 5.4.8.17 5.4.8.18 5.4.8.19	APP-102 APP-103 APP-104	03 03 01 02	September 2023 September 2023 April 2023 April 2023 April 2023	Habitats Regulations Assessment Report Habitats Regulations Assessment Report (tracked)  Proposed WWTP Arboricultural Impact Assessment  Wildlife Hazard Management Plan  Waterbeach Pipeline Arboricultural Impact Assessment		https://infrastructure.planninginspectorate.gov.uk/wp-content/ipc/uploads/projects/WW010003/WW010003-000724-5.4.8.17%20ES%20Volume%204%20Chapter%208%20Appendix%208.17%20Proposed%20Waste%20Water%20Treat ment%20Plant%20Arboricultural%20Impact%20Assessment%20.pdf https://infrastructure.planninginspectorate.gov.uk/wp-content/ipc/uploads/projects/WW010003/WW010003-000725-5.4.8.18%20ES%20Volume%204%20Chapter%208%20Appendix%208.18%20Wildlife%20Hazard%20Manaq ement%20Plan.pdf https://infrastructure.planninginspectorate.gov.uk/wp-content/ipc/uploads/projects/WW010003/WW010003-000725-5.4.8.18%20ES%20Volume%204%20Chapter%208%20Appendix%208.18%20Wildlife%20Hazard%20Manaq ement%20Plan.pdf https://infrastructure.planninginspectorate.gov.uk/wp-content/ipc/uploads/projects/WW010003/WW010003-000726-5.4.8.19%20ES%20Volume%204%20Chapter%208%20Appendix%208.19%20Waterbeach%20Pipeline%20A rboricultural%20Impact%20Assessment.pdf https://infrastructure.planninginspectorate.gov.uk/wp-content/ipc/uploads/projects/WW010003/WW010003-000728-5.4.8.20%20ES%20Volume%204%20Appendix%208.20%20Bat%20Natural%20England%20Ghost%20Licen ce%20Method%20Statement.pdf https://infrastructure.planninginspectorate.gov.uk/wp-content/ipc/uploads/projects/WW010003/WW010003-000729-5.4.8.21%20ES%20Volume%204%20Chapter%208%20Appendix%208.21%20Confidential%20Badqer%20Ghost%20Licence%20Method%20Statement.pdf
5.4.8.16 5.4.8.17 5.4.8.18 5.4.8.19 5.4.8.20	APP-102  APP-103  APP-104  APP-105	03 03 01 02 01	September 2023 September 2023 April 2023 April 2023 April 2023 April 2023	Habitats Regulations Assessment Report Habitats Regulations Assessment Report (tracked)  Proposed WWTP Arboricultural Impact Assessment  Wildlife Hazard Management Plan  Waterbeach Pipeline Arboricultural Impact Assessment  Natural England Ghost Licence Method Statement - Bats		https://infrastructure.planninginspectorate.gov.uk/wp-content/ipc/uploads/projects/WW010003/WW010003-000724-5.4.8.17%20ES%20Volume%204%20Chapter%208%20Appendix%208.17%20Proposed%20Waste%20Water%20Treat ment%20Plant%20Arboricultural%20Impact%20Assessment%20.pdf https://infrastructure.planninginspectorate.gov.uk/wp-content/ipc/uploads/projects/WW010003/WW010003-000725-5.4.8.18%20ES%20Volume%204%20Chapter%208%20Appendix%208.18%20Wildlife%20Hazard%20Manaq ement%20Plan.pdf https://infrastructure.planninginspectorate.gov.uk/wp-content/ipc/uploads/projects/WW010003/WW010003-000726- 5.4.8.18%20ES%20Volume%204%20Chapter%208%20Appendix%208.18%20Wildlife%20Hazard%20Manaq ement%20Plan.pdf https://infrastructure.planninginspectorate.gov.uk/wp-content/ipc/uploads/projects/WW010003/WW010003-000726- 5.4.8.19%20ES%20Volume%204%20Chapter%208%20Appendix%208.19%20Waterbeach%20Pipeline%20A poricultural%20Impact%20Assessment.pdf https://infrastructure.planninginspectorate.gov.uk/wp-content/ipc/uploads/projects/WW010003/WW010003-000729- 5.4.8.20%20ES%20Volume%204%20Appendix%208.20%20Bat%20Natural%20England%20Ghost%20Licen ce%20Method%20Statement.pdf https://infrastructure.planninginspectorate.gov.uk/wp-content/ipc/uploads/projects/WW010003/WW010003-000729- 5.4.8.21%20ES%20Volume%204%20Chapter%208%20Appendix%208.21%20Confidential%20Badger%20G

5.4.8.23		01	September 2023	Preliminary Environmental Appraisal		
5.4.8.24		01	September 2023	outline Outfall Management and Monitoring Plan		
Appendices - C	hapter 9: Clima	te Resilience				
<del>5.4.9.1</del>	APP-108	<del>02</del>	April 2023	Asset Management Plan		https://infrastructure.planninginspectorate.gov.uk/wp-content/ipc/uploads/projects/\data\010003/WW010003-000738-5-4-9-1%20E5%20Volume%204%20Chapter%209%20Appendix%209-1%20Asset%20management%20plan.pdf
5.4.9.1		03	September 2023	Asset Management Plan	Misaligned bullet points fixed on page 6	
5.4.9.1 5.4.9.2		03 01	September 2023	Asset Management Plan (tracked)	Tracked changes against original submission version dated April 2023	
	Chapter 10: Carb		September 2023	outline Carbon Management Plan		
5.4.10.1	APP-109	01	April 2023	GHG Calculations		https://infrastructure.planninginspectorate.gov.uk/wp-content/ipc/uploads/projects/WW010003/WW010003- 000644-
Appendices - C	Chapter 11: Com	munity				5.4.10.1%20ES%20Volume%204%20Chapter%2010%20Appendix%2010.1%20GHG%20Calculations.pdf
						https://infrastructure.planninginspectorate.gov.uk/wp-content/ipc/uploads/projects/WW010003/WW010003-
5.4.11.1	APP-110	01	April 2023	Community Questionnaire		000645- 5.4.11.1%20ES%20Volume%204%20Chapter%2011%20Appendix%2011.1%20Community%20Questionnair e.pdf
Appendices - C	hapter 12: Heal	th				
5.4.12.1	APP-111	01	April 2023	Screening		https://infrastructure.planninginspectorate.gov.uk/wp-content/ipc/uploads/projects/WW010003/WW010003-000646-5.4.12.1%20ES%20Volume%204%20Chapter%2012%20Appendix%2012.1%20Health%20Screening.pdf
5.4.12.2	APP-112	01	April 2023	Health Evidence Review		https://infrastructure.planninginspectorate.gov.uk/wp-content/ipc/uploads/projects/WW010003WW010003-000647-5.4.12.2%20ES%20Volume%204%20Chapter%2012%20Appendix%2012.2%20Health%20Evidence%20Review.pdf
5.4.12.3	APP-113	<del>01</del>	April 2023	Mental Wellbeing Impact Assessment (MWIA)		https://infrastructure.planninginspectorate.gov.uk/wp-content/ipc/uploads/projects/WW010003-WW010003-000648-5.4.12.3%20ES%20Volume%204%20Chapter%2012%20Appendix%2012.3%20Health%20Mental%20Wellbeing%20Impact%20Assessment%20(MWIA).pdf
5.4.12.3 5.4.12.3		02 02	September 2023 September 2023	Mental Wellbeing Impact Assessment (MWIA) Mental Wellbeing Impact Assessment (MWIA) (tracked)	Document has been amended to add further detail in Annex A Tracked changes against original submission version dated April 2023	ing Azomipaci Azon SSSSMent Azotim Wing pai
	hapter 13: Histo		· · · · · · · · · · · · · · · · · · ·	,,,,,,,,,,,,,,,,,,,,,,,,,,,,,,,,,,,,,,,	γ γ γ	
<del>5.4.13.1</del>	APP-114	<del>01</del>	April 2023	Historic Environment Baseline Report		https://infrastructure.planninginspectorate.gov.uk/wp-content/ipc/uploads/projects/WW010003/WW010003-000649-5-4-13-1%20ES%20Volume%204%20Chapter%2012%20Appendix%2013-1%20Historic%20Environment%20
5.4.13.1		02	September 2023	Historic Environment Baseline Report	Rule 9 edits.	Baseline%20Assessment.pdf
5.4.13.1		02	September 2023	Historic Environment Baseline Report (tracked)	Tracked changes against original submission version dated April 2023	
<del>5.4.13.2</del>	APP-115	<del>01</del>	April 2023	Gazetteer of Assets		https://infrastructure.planninginspectorate.gov.uk/wp-content/ipc/uploads/projects/WW010003/WW010003-000650-5.4.13.2%20ES%20Volume%204%20Chapter%2013%20Appendix%2013.2%20Gazetteer%20of%20Assets.pdf
5.4.13.2		02	September 2023	Gazetteer of Assets	Formatting and figure amended in line with comments in Procedural Decision dated 10.08.2	023
5.4.13.2		02	September 2023	Gazetteer of Assets (tracked)	Tracked changes against original submission version dated April 2023	
5.4.13.3	APP-116	01	April 2023	Historic Landscape Characterisation		https://infrastructure.planninginspectorate.gov.uk/wp-content/ipc/uploads/projects/WW010003/WW010003-000651- 5.4.13.3%20ES%20Volume%204%20Chapter%2013%20Appendix%2013.3%20Historic%20Landscape%20Classification.pdf
5.4.13.4	APP-117	01	April 2023	Historic Environment Impact Assessment Tables		https://infrastructure.planninginspectorate.gov.uk/wp-content/ipc/uploads/projects/WW010003/WW010003-000652- 5.4.13.4%20ES%20Volume%204%20Chapter%2013%20Appendix%2013.4%20Historic%20Environment%20 Impact%20assessment%20tables.pdf
5.4.13.4 5.4.13.4		02 02	September 2023 September 2023	Historic Environment Impact Assessment Tables Historic Environment Impact Assessment Tables (tracked)	Formatting amended in line with comments in Procedural Decision dated 10.08.2023  Tracked changes against original submission version dated April 2023	
5.4.13.5	APP-118	02	April 2023	Geophysical Surveys		https://infrastructure.planninginspectorate.gov.uk/wp-content/ipc/uploads/projects/WW010003/WW010003-000758-5.4.13.5%20ES%20Volume%204%20Appendix%2013.5%20Geophysical%20Surveys.pdf
5.4.13.5	APP-119	03	April 2023	Trial Trenching Surveys		https://infrastructure.planninginspectorate.gov.uk/wp-content/ipc/uploads/projects/WW010003/WW010003-000653-5.4.13.5%20ES%20Volume%203%20Chapter%2013%20Appendix%2013.5%20Trial%20Trenching%20Surveys.pdf
5.4.13.6	APP-120	01	April 2023	Gazetteer of Events		https://infrastructure.planninginspectorate.gov.uk/wp-content/ipc/uploads/projects/WW010003/WW010003-000654-5_4.13.6%20ES%20Volume%204%20Chapter%2013%20Appendix%2013.6%20Gazetteer%20of%20Events.pdf
5.4.13.7	APP-121	01	April 2023	Gazetteer of Find Spots		https://infrastructure.planninginspectorate.gov.uk/wp-content/ipc/uploads/projects/WW010003/WW010003-000655- 5.4.13.7%20ES%20Volume%204%20Chapter%2013%20Appendix%2013.7%20Gazetteer%20of%20Find%2
5.4.13.8			September 2023	Framework Archaeological Mitigation Strategy		OSpots.pdf
	Chapter 14: Land	Quality				
5.4.14.1	APP-122	<del>01</del>	April 2023	Preliminary Risk Assessment Report		https://infrastructure.planninginspectorate.gov.uk/wp-content/ipc/uploads/projects/WW010003/WW010003- 900656- 5.4.14.1%20ES%20Volume%204%20Chapter%2014%20Appendix%2014.1%20Preliminary%20Risk%20Assessment.pdf
5.4.14.1 5.4.14.1		02 02	September 2023 September 2023	Preliminary Risk Assessment Report Preliminary Risk Assessment Report (tracked)	Tracked changes against original submission version dated April 2023	
5.4.14.2	APP-123	01	April 2023	Contaminated Land Risk Assessments		https://infrastructure.planninginspectorate.gov.uk/wp-content/ipc/uploads/projects/WW010003/WW010003-000657- 5.4.14.2%20ES%20Volume%204%20Chapter%2014%20Appendix%2014.2%20Contaminated%20Land%20 Risk%20Assessments.pdf

						https://infrastructure.planninginspectorate.gov.uk/wp-content/ipc/upleads/projects/WW010003/WW010003-000658-
5.4.14.3	APP-124	01	April 2023	GeoEnvironmental results – proposed WWTP		5.4.14.3%20ES%20Volume%204%20Chapter%2014%20Appendix%2014.3%20Geoenvironmental%20Result s%20-%20proposed%20WWTP.pdf
5.4.14.3 5.4.14.3		02 02	September 2023 September 2023	GeoEnvironmental results - proposed WWTP GeoEnvironmental results - proposed WWTP (tracked)	Document updated in line with the comments in Procedural Decision dated 10.08.2023  Tracked changes against original submission version dated April 2023	
<del>5.4.14.4</del>	APP-125	01	April 2023	Geoenvironmental results - Waterbeach		https://infrastructure.planninginspectorate.gov.uk/wp-content/ipc/uploads/projects/WW010003/WW010003-000659-5-4:14.4%20ES%20Volume%204%20Chapter%2014%20Appendix%2014.4%20Geoenvironmental%20Results%20-%20Waterbeach.pdf
5.4.14.4		02	April 2023	Geoenvironmental results -Waterbeach	Document updated in line with the comments in Procedural Decision dated 10.08.2023	one reconstruction of the control of
5.4.14.4		02	April 2023	Geoenvironmental results -Waterbeach (tracked)	Tracked changes against original submission version dated April 2023	https://infrastructure.planninginspectorate.gov.uk/wp-content/ipc/uploads/projects/WW010003/WW010003-
5.4.14.5	APP-126	01	April 2023	Mineral Safeguarding Area Calculation		000660- 5.4.14.5%20ES%20Volume%204%20Chapter%2014%20Appendix%2014.5%20Mineral%20Safeguarding%2 0Area%20calculation.pdf
5.4.14.6		01	September 2023	Groundwater Investigation Report for Cambridge WWTP		
5.4.14.7		01	September 2023	Ground Investigation Report for Cambridge Waste Water Treatment Plant		
5.4.14.8		01	September 2023	Ground Investigation Report for Cambridge Waste Water Treatment Plant – phase B		
5.4.14.9 5.4.14.10		01 01	September 2023 September 2023	Preliminary Ground Investigation Factual Report Cambridge WWTP  Geotechnical Interpretative Report		
	hapter 15: Lan			Control interpretative report		
5.4.15.1	APP-127	01	April 2023	Photomontages		https://infrastructure.planninginspectorate.gov.uk/wp-content/ipc/uploads/projects/WW010003/WW010003-000661-5.4.15.1%20ES%20Volume%204%20Chapter%2015%20Appendix%2015.1%20Photomontages.pdf https://infrastructure.planninginspectorate.gov.uk/wp-content/ipc/uploads/projects/WW010003/WW010003-
<del>5.4.15.2</del>	APP-128	01	April 2023	Summer & Winter Views		000662- 5.4.15.2%20ES%20Volume%204%20Chapter%2015%20Appendix%2015.2%20Summer%20&%20Winter%2
5.4.15.2		02	September 2023	Summer & Winter Views	Labels on Photographs of viewpoint (VP) 2, VP 16 and VP41 updated in line with comments in procedural decision dated 10.08.2023	
5.4.15.2		02	September 2023	Summer & Winter Views (tracked)	Tracked changes against original submission version dated April 2023	
<del>5.4.15.3</del>	APP-129	01	April 2023	Lighting Assessment Report		https://infrastructure.planninginspectorate.gov.uk/wp-content/ipc/uploads/projects/WW010003/WW010003-000663-5-4-15-3%20E5%20Volume%204%20Chapter%2015%20Appendix%2015-3%20Lighting%20Assessment%20Report.pdf
5.4.15.3		02	September 2023	Lighting Assessment Report	Formatting updated throughout the document	
5.4.15.3		02	September 2023	Lighting Assessment Report (tracked)	Tracked changes against original submission version dated April 2023	https://infrastructure.planninginspectorate.gov.uk/wp-content/ipc/uploads/projects/WW010003/WW010003-
5.4.15.4	APP-130	01	April 2023	Glint & Glare assessment		000664- 5.4.15.4%20ES%20Volume%204%20Chapter%2015%20Appendix%2015.4%20Glint%20and%20Glare%20A ssessment.pdf https://infrastructure.planninginspectorate.gov.uk/wp-content/ipc/uploads/projects/WW010003/WW010003-
5.4.15.5	APP-131	01	April 2023	Landscape and Visual Impact Assessment		000665- 5.4.15.5%20ES%20Volume%204%20Chapter%2015%20Appendix%2015.5%20Landscape%20and%20visua
Appendices - C	hapter 16: Mat	terial Resourc	ces and Waste			
5.4.16.1	APP-132	01	April 2023	Waste and Material Estimates		https://infrastructure.planninginspectorate.gov.uk/wp-content/ipc/uploads/projects/WW010003/WW010003-000666-5.4.16.1%20ES%20Volume%204%20Chapter%2016%20Appendix%2016.1%20Material%20Resources%20 Requirements%20and%20Waste%20Estimates.pdf
Appendices - C	hapter 17: Noi	se and Vibrat	ion			
5.4.17.1	APP-133	01	April 2023	Noise Guidance and Policy		https://infrastructure.planninginspectorate.gov.uk/wp-content/ipc/uploads/projects/WW010003/WW010003-000667-5.4.17.1%20ES%20Volume%204%20Chapter%2017%20Appendix%2017.1%20Noise%20and%20Vibration%
						20Guidance%20and%20Policy.pdf https://infrastructure.planninginspectorate.gov.uk/wp-content/ipc/uploads/projects/WW010003/WW010003-
5.4.17.2	APP-134	01	April 2023	Noise Baseline Noise Report		000668- 5-4-17-2%20ES%20Volume%204%20Chapter%2017%20Appendix%2017.2%20Baseline%20Noise%20Repo
5.4.17.2		02	April 2023	Noise Baseline Noise Report	Amended Section 2 of the Baseline Noise Report to remove the page breaks errors between	
5.4.17.2		02	April 2023	Noise Baseline Noise Report (tracked)	table numbers.  Tracked changes against original submission version dated April 2023	
5.4.17.3	APP-135	01	April 2023	Construction Noise Assessment		https://infrastructure.planninginspectorate.gov.uk/wp-content/ipc/uploads/projects/WW010003/WW010003-000669-5.4.17.3%20ES%20Volume%204%20Chapter%2017%20Appendix%2017.3%20Construction%20Noise%20A
						ssessment.pdf https://infrastructure.planninginspectorate.gov.uk/wp-content/ipc/uploads/projects/WW010003/WW010003-
5.4.17.4	APP-136	01	April 2023	Operational Noise Sources		000670- 5.4.17.4%20ES%20Volume%204%20Chapter%2017%20Appendix%2017.4%20Operational%20Noise%20Sources.pdf
Appendices - C	hapter 18: Odo	our				https://infrastructure.planninginspectorate.gov.uk/wp-content/ipc/uploads/projects/WW010003/WW010003-
5.4.18.1	APP-137	01	April 2023	Odour Assessment Method & Effect Summary		000671- 5.4.18.1%20ES%20Volume%204%20Chapter%2018%20Appendix%2018.1%20Odour%20Assessment%20 Method%20and%20Effects%20Summary.pdf
<del>5.4.18.2</del>	APP-138	01	April 2023	Odour Impact Assessment		https://infrastructure.planninginspectorate.gov.uk/wp-content/ipc/uploads/projects/WW010003/WW010003-000672-
5.4.18.2		03	September 2023	Odour Impact Assessment	Formatting updated throughout the document	5.4.18.2%20E5%20Volume%204%20Chapter%2018%20Appendix%2018.2%20Odour%20Impact%20Assessment.pdf
5.4.18.2		03	September 2023	Odour Impact Assessment (tracked)	Tracked changes against original submission version dated April 2023	

5.4.18.3	APP-139	01	April 2023	Sniff test survey report		https://infrastructure.planninginspectorate.gov.uk/wp-content/ipc/uploads/projects/WW010003/WW010003-000673-5.4.18.3%20ES%20Volume%204%20Chapter%2018%20Appendix%2018.3%20Sniff%20Test%20Survey%20Report.pdf
5.4.18.4	APP-140	<del>01</del>	April 2023	Preliminary Odour Management Plan		https://infrastructure.planninginspectorate.gov.uk/wp-content/ipc/uploads/projects/WW010003/WW010003-000674-5-4.18.4%20E5%20Volume%204%20Chapter%2018%20Appendix%2018.4%20Preliminary%20Odour%20Management %20Plan.pdf
5.4.18.4 5.4.18.4		03 03	September 2023 September 2023	Preliminary Odour Management Plan Preliminary Odour Management Plan (tracked)	Formatting updated throughout the document Tracked changes against original submission version dated April 2023	70EOT TOTI-POT
Appendices - C	hapter 19: Traff	ic and Trans	oort			
5.4.19.1	APP-141	01	April 2023	Baseline - Traffic surveys		https://infrastructure.planninginspectorate.gov.uk/wp-content/ipc/uploads/projects/WW010003/WW010003-000675-5.4.19.1%20ES%20Volume%204%20Chapter%2019%20Appendix%2019.1%20Baseline%20-%20Traffic%20surveys.pdf
5.4.19.2	APP-142	01	April 2023	Re-survey - May 2022 traffic surveys		https://infrastructure.planninginspectorate.gov.uk/wp-content/ipc/uploads/projects/WW010003/WW010003-000676-5.4.19.2%20ES%20Volume%204%20Chapter%2019%20Appendix%2019.2%20Re-survey%20-%20May%202022%20traffic%20surveys.pdf https://infrastructure.planninginspectorate.gov.uk/wp-content/ipc/uploads/projects/WW010003/WW010003-
5.4.19.3	APP-143	<del>02</del>	April 2023	Transport Assessment		600678- 5.4.19.3%20ES%20Volume%204%20Chapter%2019%20Appendix%2019.3%20Transport%20Assessment.p
5.4.19.3 5.4.19.3		03 03	September 2023 September 2023	Transport Assessment Transport Assessment (tracked)	Tracked changes against original submission version dated April 2023	https://infrastructure.planningingnostarate.gov.uk/up.content/ing/upleads/projects/MW040002ANW040002
<del>5.4.19.3</del>	APP-144	<del>02</del>	April 2023	Transport Assessment Appendix A - Figures		https://infrastructure.planninginspectorate.gov.uk/wp-content/ipc/uploads/projects/WW010003/WW010003-000677- 5.4.19.3%20ES%20Volume%204%20Chapter%2019%20Appendix%2019.3%20Transport%20Assessment%20Appendix%20A%20-%20Figures.pdf
5.4.19.3		03	September 2023	Transport Assessment Appendix A - Figures		<u> </u>
5.4.19.4	APP-145	01	April 2023	Pedestrian Counts		https://infrastructure.planninginspectorate.gov.uk/wp-content/ipc/uploads/projects/WW010003/WW010003-000679-
5.4.19.5	APP-146	01	April 2023	Traffic flow diagrams		5.4.19.4%20ES%20Volume%204%20Chapter%2019%20Appendix%2019.4%20Pedestrian%20Counts.pdf https://infrastructure.planninginspectorate.gov.uk/wp-content/ipc/uploads/projects/WW010003/WW010003-000680-5.4.19.5%20ES%20Volume%204%20Chapter%2019%20Appendix%2019.5%20Traffic%20flow%20diagrams.
5.4.19.6	APP-147	01	April 2023	Junction capacity reports		pdf https://infrastructure.planninginspectorate.gov.uk/wp-content/ipc/uploads/projects/WW010003/WW010003-000681- 5.4.19.6%20ES%20Volume%204%20Chapter%2019%20Appendix%2019.6%20Junction%20capacity%20rep
<del>5.4.19.7</del>	APP-148	<del>02</del>	April 2023	Construction Traffic Management Plan		orts.pdf https://infrastructure.planninginspectorate.gov.uk/wp-content/ipc/uploads/projects/WW010003/WW010003-000682- 5.4.19.7%20ES%20Volume%204%20Chapter%2019%20Appendix%2019.7%20Construction%20Traffic%20
5.4.19.7		03	September 2023	Construction Traffic Management Plan	Figure 3.1 has been updated and incorporated into Page 11 as Figure 4.1. Paragraph 7.3.2 has been updated to signpost to the Community Liaison Plan	Management%20Plan.pdf
5.4.19.7		03	September 2023	Construction Traffic Management Plan (tracked)	Tracked changes against original submission version dated April 2023	
5.4.19.8	APP-149	01	April 2023	Operational Workers Travel Plan		https://infrastructure.planninginspectorate.gov.uk/wp-content/ipc/uploads/projects/WW010003/WW010003-000683-5.4.19.8%20FS%20Volume%204%20Chapter%2019%20Appendix%2019.8%20Operational%20Workers%20 Travel%20Plan.pdf
5.4.19.9	APP-150	01	April 2023	Construction Workers Travel Plan		https://infrastructure.planninginspectorate.gov.uk/wp-content/ipc/uploads/projects/WW010003/WW010003-000684-5.4.19.9%20E5%20Volume%204%20Chapter%2019%20Appendix%2019.9%20Construction%20Workers%20Travel%20Plan.pdf
5.4.19.10 5.4.19.11	hapter 20: Wate	01 01	September 2023 September 2023	Outline Operational Logistics Traffic Plan Road Safety Audit		
Appendices - C	napter 20. wate	er Resources				https://infrastructure.planninginspectorate.gov.uk/wp-content/ipc/uploads/projects/WW010003/WW010003-
5.4.20.1	APP-151	02	April 2023	Flood Risk Assessment		000691- 5.4.20.1%20ES%20Volume%204%20Chapter%2020%20Appendix%2020.1%20Flood%20Risk%20Assessment.pdf
5.4.20.2	APP-152	01	April 2023	Water walkover		https://infrastructure.planninginspectorate.gov.uk/wp-content/ipc/uploads/projects/WW010003/WW010003-000695-5.4.20.2%20ES%20Volume%204%20Chapter%2020%20Appendix%2020.2%20Water%20walkover.pdf
5.4.20.3	APP-153	01	April 2023	WFD Assessment Report		https://infrastructure.planninginspectorate.gov.uk/wp-content/ipc/uploads/projects/WW010003/WW010003-000696-5.4.20.3%20ES%20Volume%204%20Chapter%2020%20Appendix%2020.3%20WFD%20Assessment%20Report.pdf
5.4.20.4	APP-154	01	April 2023	Dewatering / Pump Test Technical Note		https://infrastructure.planninginspectorate.gov.uk/wp-content/ipc/uploads/projects/WW010003/WW010003-000697-5.4.20.4%20ES%20Volume%204%20Chapter%2020%20Appendix%2020.4%20Dewatering%20Pump%20Test%20Technical%20Note.pdf
<del>5.4.20.5</del>	APP-155	01	April 2023	Fluvial Model Report		https://infrastructure.planninginspectorate.gov.uk/wp-centent/ipc/upleads/projects/WW010003/WW010003-000698-5-4:20.5%20ES%20Volume%204%20Chapter%2020%20Appendix%2020.5%20Fluvial%20Medel%20Report.pdf
5.4.20.5		02	April 2023	Fluvial Model Report	Corrected the text mix up between documents.	
5.4.20.5		02	April 2023	Fluvial Model Report (tracked)	Tracked changes against original submission version dated April 2023	https://infractruature.planningingnostoral
<del>5.4.20.6</del>	APP-156	<del>01</del>	April 2023	3D Velocity/mixing model		https://infrastructure.planninginspectorate.gov.uk/wp-content/ipc/uploads/projects/WW010003/WW010003-000699-5-4:20.6%20ES%20Volume%204%20Chapter%2020%20Appendix%2020.6%203D%20Velocity%20mixing%20model.pdf
5.4.20.6 5.4.20.6		02 02	April 2023 April 2023	3D Velocity/mixing model 3D Velocity/mixing model (tracked)	Corrected the text mix up between documents.  Tracked changes against original submission version dated April 2023	

6.1.14	APP-178	01	April 2023	Phase One (Non-statutory) Consultation Summary Report		https://infrastructure.planninginspectorate.gov.uk/wp-content/ipc/uploads/projects/WW010003/WW010003-000565-6.1.14%20Consultation%20Appendix%20Phase%20One%20(Non-Statutory)%20Consultation%20Summary%20Report.pdf
6.1.13	APP-177	01	April 2023	Phase One (Non-statutory) Consultation Advertisements (and extension advert)		https://infrastructure.planninginspectorate.gov.uk/wp-content/ipc/uploads/projects/WW010003/WW010003-000564-6.1.13%20Consultation%20Appendix%20Phase%20One%20(Non-statutory)%20Consultation%20Advertisements%20(and%20extension%20advert).pdf
6.1.12	APP-176	01	April 2023	Phase One (Non-statutory) Community Consultation Materials		https://infrastructure.planninginspectorate.gov.uk/wp-content/ipc/uploads/projects/WW010003/WW010003-000563-6.1.12%20Consultation%20Appendix%20Phase%20One%20(Non-statutory)%20Consultation%20Materials.pdf
6.1.11	APP-175	01	April 2023	Core Consultation Zone		https://infrastructure.planninginspectorate.gov.uk/wp-content/ipc/uploads/projects/WW010003/WW010003-000562-6.1.11%20Consultation%20Appendix%20Core%20Consultation%20Zone.pdf
6.1.10		02	September 2023	Section 47 Statement of Community Consultation Advertisements (tracked)	Tracked changes against original submission version dated April 2023	
6.1.10		02	September 2023	Section 47 Statement of Community Consultation Advertisements	Updated to reflect the Section 51 advice by including the advertisement as published in the Cambridge News and Cambridge Independent and the respective editions' front covers.	
6.1.10	APP-174	01	April 2023	Section 47 Statement of Community Consultation Advertisements		6.1.10%20Consultation%20Report%20Appendix%20Section%2047%20Statement%20of%20Community%20Consultation%20Advertisements.pdf
				Statement of Community Consultation – Compliance Checklist		000594-6.1.9%20Statement%20of%20Community%20Consultation%20-%20Compliance%20Checklist.pdf https://infrastructure.planninginspectorate.gov.uk/wp-content/ipc/uploads/projects/WW010003/WW010003-000561-
6.1.9	APP-173	01	April 2023	Consultation (SoCC)		%20-%20Final%20Statement%20of%20Community%20Consultation%20(SoCC).pdf  https://infrastructure.planninginspectorate.gov.uk/wp-content/ipc/uploads/projects/WW010003/WW010003-
6.1.8	APP-172	01	April 2023	Section 47, Duty to Consult Local Community – Final Statement of Community		https://infrastructure.planninginspectorate.gov.uk/wp-content/ipc/uploads/projects/WW010003/WW010003-000593-6.1.8%20Consultation%20Appendix%20Section%2047.%20Duty%20to%20Consult%20Local%20Community
6.1.7	APP-171	01	April 2023	Section 47, Duty to Consult Local Community – Draft Statement of Community Consultation (SoCC)		000592- 6.1.7%20Consultation%20Appendix%20Section%2047,%20Duty%20to%20Consult%20Local%20Community %20-%20Draft%20Statement%20of%20Community%20Consultation%20(SoCC).pdf
6.1.6	APP-170	01	April 2023	Section 47, Duty to Consult Local Community – Statement of Community Consultation Cover Letter to Planning Authorities		%20- %20Statement%20of%20Community%20Consultation%20Cover%20Letter%20to%20Planning%20Authorities_pdf https://infrastructure.planninginspectorate.gov.uk/wp-content/ipc/uploads/projects/WW010003/WW010003-
616	ADD 170	01	April 2022			https://infrastructure.planninginspectorate.qov.uk/wp-content/ipc/uploads/projects/WW010003/WW010003-000591-6.1.6%20Consultation%20Appendix%20Section%2047,%20Duty%20to%20Consult%20Local%20Community
6.1.5	APP-169	01	April 2023	Consultees Consulted under Section 42 of Planning Act 2008		000590- 6.1.5%20Consultees%20Consulted%20under%20Section%2042%20of%20the%20Planning%20Act%202008.
6.1.4	APP-168	01	April 2023	Section 46 Notification to PINS		https://infrastructure.planninginspectorate.gov.uk/wp-content/ipc/uploads/projects/WW010003/WW010003-000589-6.1.4%20Consultation%20Appendix%20Section%2046%20Notification%20to%20PINS.pdf https://infrastructure.planninginspectorate.gov.uk/wp-content/ipc/uploads/projects/WW010003/WW010003-
6.1.3	APP-167	01	April 2023	Applicant Regard to Section 42 Consultation Responses		https://infrastructure.planninginspectorate.gov.uk/wp-content/ipc/uploads/projects/WW010003/WW010003-000583-6.1.3%20Applicant%20Regard%20to%20Section%2042%20Consultation%20Responses.pdf
6.1.2	APP-166	01	April 2023	Applicant Regard to Section 47 Consultation Responses		https://infrastructure.planninginspectorate.gov.uk/wp-content/ipc/uploads/projects/WW010003/WW010003-000572-6.1.2%20Applicant%20Regard%20to%20Section%2047%20Consultation%20Responses.pdf
6.1.1	APP-165	01	April 2023	Consultation Compliance Checklist		https://infrastructure.planninginspectorate.gov.uk/wp-content/ipc/uploads/projects/WW010003/WW010003-000560-6.1.1%20Consultation%20Compliance%20Checklist.pdf
6.1 6.1		02 02	September 2023 September 2023	Consultation Report Consultation Report (tracked)	Formatting updated throughout the document Tracked changes against original submission version dated April 2023	
6.1	APP-164	<del>01</del>	April 2023	Consultation Report		https://infrastructure.planninginspectorate.gov.uk/wp-content/ipc/uploads/projects/WW010003/WW010003-000595-6.1%20Consultation%20Report.pdf
	PORTS AND ST					S.4.21.1%2UE5%2UVolume%2U4%2UCnapter%2U21%2UAppendix%2U21.1%2UPreliminary%2UCOMAH%2U Assessment.pdf
5.4.21.1	APP-163	01	April 2023	Preliminary COMAH Assessment		https://infrastructure.planninginspectorate.gov.uk/wp-content/ipc/uploads/projects/WW010003/WW010003-000703-5.4.21.1%20ES%20Volume%204%20Chapter%2021%20Appendix%2021.1%20Preliminary%20COMAH%20
	hapter 20: Wat		·			000694- 5.4.20.12%20ES%20Volume%204%20Chapter%2020%20Appendix%2020.12%20Drainage%20Strategy.pdf
5.4.20.12	APP-162	01	April 2023	Drainage Strategy		cling%20Centre%20Discharge%20Consent%20Water%20Quality%20and%20Ecological%20Assessment.pdf  https://infrastructure.planninginspectorate.gov.uk/wp-content/ipc/uploads/projects/WW010003/WW010003-000694-
5.4.20.11	APP-161	01	April 2023	Milton Water Recycling Centre Discharge Consent Water Quality and Ecological Assessment		https://infrastructure.planninginspectorate.qov.uk/wp-content/ipc/uploads/projects/WW010003/WW010003-000693-5.4.20.11%20ES%20Volume%204%20Chapter%2020%20Appendix%2020.11%20Milton%20Water%20Recy
5.4.20.10	APP-160	01	April 2023	Storm model report		000692- 5.4.20.10%20ES%20Volume%204%20Chapter%2020%20Appendix%2020.10%20Storm%20model%20repor
5.4.20.9	APP-159	01	April 2023	HIA (Site Selection Stage)		000702- 5.4.20.9%20ES%20Volume%204%20Chapter%2020%20Appendix%2020.9%20HIA%20(Site%20Selection%20Stage).pdf https://infrastructure.planninginspectorate.gov.uk/wp-content/ipc/uploads/projects/WW010003/WW010003-
5.4.20.8	APP-158	01	April 2023	Update to Contaminant Transport Note		5.4.20.8%20ES%20Volume%204%20Chapter%2020%20Appendix%2020.8%20Update%20to%20Contamina nt%20Transport%20Model.pdf https://infrastructure.planninginspectorate.gov.uk/wp-content/ipc/uploads/projects/WW010003/WW010003-
						df https://infrastructure.planninginspectorate.gov.uk/wp-content/ipc/uploads/projects/WW010003/WW010003-000701-
5.4.20.7	APP-157	01	April 2023	Outfall CFD Report		https://infrastructure.planninginspectorate.gov.uk/wp-content/ipc/uploads/projects/WW010003/WW010003-000700-5.4.20.7%20ES%20Volume%204%20Chapter%2020%20Appendix%2020.7%20Outfall%20CFD%20Report.p

6.1.15	APP-179	01	April 2023	Site Selection Report		https://infrastructure.planninginspectorate.gov.uk/wp-content/ipc/uploads/projects/WW010003/WW010003-000566-6.1.15%20Consultation%20Appendix%20Site%20Selection%20Report.pdf
6.1.16	APP-180	01	April 2023	Publicity of Phase Two (Statutory Phase One) Section 47 Community Consultation Events		https://infrastructure.planninginspectorate.gov.uk/wp-content/ipc/uploads/projects/WW010003/WW010003-000567- 6.1.16%20Consultation%20Appendix%20Publicity%20of%20Phase%20Two%20(Statutory%20Phase%20One)%20Community%20Consultation%20Events.pdf
6.1.17	APP-181	01	April 2023	Phase Two (Statutory Phase One) Section 47 Community Consultation Materials		https://infrastructure.planninginspectorate.gov.uk/wp-content/ipc/uploads/projects/WW010003/WW010003-000568-6.1.17%20Consultation%20Appendix%20Phase%20Two%20(Statutory%20Phase%20One)%20Section%204.7%20Community%20Consultation%20Materials%20a.pdf
6.1.17	APP-182	01	April 2023	Phase Two (Statutory Phase One) Section 47 Community Consultation Materials b		https://infrastructure.planninginspectorate.gov.uk/wp-content/ipc/uploads/projects/WW010003/WW010003-000569-6.1.17%20Consultation%20Appendix%20Phase%20Two%20(Statutory%20Phase%20One)%20Section%204.7%20Community%20Consultation%20Materials%20b.pdf
6.1.18	APP-183	01	April 2023	Phase Two (Statutory Phase One) Section 47 Consultation Summary Report		https://infrastructure.planninginspectorate.gov.uk/wp-content/ipc/uploads/projects/WW010003/WW010003-000570-6.1.18%20Consultation%20Appendix%20Phase%20Two%20Consultation%20Summary%20Report.pdf
6.1.19	APP-184	01	April 2023	Publicity of Phase Three (Statutory Phase Two) Section 47 Community Consultation Events		https://infrastructure.planninginspectorate.gov.uk/wp-content/ipc/uploads/projects/WW010003/WW010003-000571-6.1.19%20Consultation%20Appendix%20Publicity%20of%20Phase%20Three%20(Statutory%20Phase%20Two)%20Community%20Consultation%20Events.pdf
6.1.20	APP-185	01	April 2023	Phase Three (Statutory Phase Two) Section 47 Community Consultation Materials		https://infrastructure.planninginspectorate.gov.uk/wp-content/ipc/uploads/projects/WW010003/WW010003-000573- 6.1.20%20Phase%20Three%20(Statutory%20Phase%20Two)%20Section%2047%20Community%20Consult ation%20Materials.pdf
6.1.21	APP-186	01	April 2023	Phase Three (Statutory Phase Two) Section 47 Consultation Summary Report		https://infrastructure.planninginspectorate.gov.uk/wp-content/ipc/uploads/projects/WW010003/WW010003-000574-6.1.21%20Consultation%20Appendix%20Phase%20Three%20Consultation%20Summary%20Report.pdf
6.1.22	APP-187	01	April 2023	Project Website and Virtual Exhibition		https://infrastructure.planninginspectorate.gov.uk/wp-content/ipc/uploads/projects/WW010003/WW010003-000575-6.1.22%20Consultation%20Appendix%20Project%20Website%20and%20Virtual%20Exhibition.pdf
6.1.23	APP-188	01	April 2023	Section 48 Notice		https://infrastructure.planninginspectorate.gov.uk/wp-content/ipc/uploads/projects/WW010003/WW010003-000576-6.1.23%20Section%2048%20Notice.pdf
6.1.24	APP-189	01	April 2023	Section 48 Notice Advertisements		https://infrastructure.planninginspectorate.gov.uk/wp-content/ipc/uploads/projects/WW010003/WW010003-000577-6.1.24%20Section%2048%20Notice%20Advertisements.pdf
6.1.25	APP-190	01	April 2023	Section 48 Site Notices and Distribution Area		https://infrastructure.planninginspectorate.gov.uk/wp-content/ipc/uploads/projects/WW010003/WW010003-000578-6.1.25%20Section%2048%20Site%20Notices%20and%20Distribution%20Area.pdf
6.1.26	APP-191	01	April 2023	Notification to Section 42 Consultees of Section 42 Consultation (24 February – 27 April 2022)		https://infrastructure.planninginspectorate.gov.uk/wp-content/ipc/uploads/projects/WW010003/WW010003-000579-6.1.26%20Notification%20to%20Section%2042%20Consultees%20of%20Section%2042%20Consultation.pdf
6.1.27	APP-192	01	April 2023	Notification to Section 44 Consultees of Section 42 Consultation		https://infrastructure.planninginspectorate.gov.uk/wp-content/ipc/uploads/projects/WW010003/WW010003-000580-6.1.27%20Notification%20to%20Section%2044%20Consultees%20of%20Section%2042%20Consultation.pdf
6.1.28	APP-193	01	April 2023	Elected Members Distribution List (Phase Three Section 47 Consultation)		https://infrastructure.planninginspectorate.gov.uk/wp-content/ipc/uploads/projects/WW010003/WW010003-000581-6.1.28%20Elected%20Members%20Distribution%20List%20(Phase%20Three%20Consultation).pdf
6.1.29	APP-194	01	April 2023	Community Working Group Meeting Minutes		https://infrastructure.planninginspectorate.gov.uk/wp-content/ipc/uploads/projects/WW010003/WW010003-000582-6.1.29%20Community%20Working%20Group%20Meeting%20Minutes.pdf https://infrastructure.planninginspectorate.gov.uk/wp-content/ipc/uploads/projects/WW010003/WW010003-
6.1.30	APP-195	01	April 2023	Targeted Statutory Consultation under Section 42 of the 2008 Act		000584- 6.1.30%20Targeted%20Statutory%20Consultation%20under%20Section%2042%20of%20the%202008%20A ct.pdf
6.1.31	APP-196	<del>01</del>	April 2023	Applicant Regard to Targeted Statutory Consultation Responses under Section 42- of the Planning Act 2008. —		https://infrastructure.planninginspectorate.gov.uk/wp-content/ipc/uploads/projects/WW010003/WW010003-000585 6.1.31%20Applicant%20Regard%20to%20Targeted%20Statutory%20Consultation%20Responses%20under%20Section %2042%20of%20the%202008%20Act.pdf
6.1.31		02	September 2023	Applicant Regard to Targeted Statutory Consultation Responses under Section 42		
			·	of the Planning Act 2008.  Applicant Regard to Targeted Statutory Consultation Responses under Section 42	Table numbers updated throughout	
6.1.31		02	September 2023	of the Planning Act 2008. (tracked)	Tracked changes against original submission version dated April 2023	
6.1.32	APP-197	01	April 2023	Section 44 Consultees		https://infrastructure.planninginspectorate.gov.uk/wp-content/ipc/uploads/projects/WW010003/WW010003-000586-6.1.32%20Section%2044%20Consultees.pdf https://infrastructure.planninginspectorate.gov.uk/wp-content/ipc/uploads/projects/WW010003/WW010003-
6.1.33	APP-198	01	April 2023	Applicant Notification to PINS under Regulation 8(1)(b) of the Environmental Regulations 2017		000587- 6.1.33%20Applicant%20Notification%20to%20PINS%20under%20Regulation%208(1)(b)%20of%20the%20Environmental%20Regulations%202017.pdf
6.1.34	APP-199	01	April 2023	Informal targeted consultation letter 27 November 2022		https://infrastructure.planninginspectorate.gov.uk/wp-content/ipc/uploads/projects/WW010003/WW010003-
VOLUME 7 - O	THER DOCUMEN	NTS		Informal targeted consultation letter 27 November 2022		000588-6.1.34%20Informal%20targeted%20consultation%20letter%2027%20November%202022.pdf
<del>7.1</del>	APP-200	<del>02</del>	April 2023	Consents and other permits register		https://infrastructure.planninginspectorate.gov.uk/wp-content/ipc/uploads/projects/WW010003/WW010003-000606-7.1%20Consents%20and%20Other%20Permits%20Register.pdf
7.1 7.1		03 03	September 2023 September 2023	Consents and other permits register Consents and other permits register (tracked)	Updated correct legislation references.  Tracked changes against original submission version dated April 2023	
7.1	APP-201	01	April 2023	Statement of Requirement	The state of the s	https://infrastructure.planninginspectorate.gov.uk/wp-content/ipc/uploads/projects/WW010003/WW010003-000607-7.2%20Statement%20of%20Requirement.pdf
7.3	APP-202	01	April 2023	Site Selection Report (NTS)		https://infrastructure.planninginspectorate.gov.uk/wp-content/ipc/uploads/projects/WW010003/WW010003-000608-7.3%20Site%20Selection%20Report%20(Non-technical%20Summary).pdf

			I			
7.4	APP-203	01	April 2023	Statement of Community Consultation		https://infrastructure.planninginspectorate.gov.uk/wp-content/ipc/uploads/projects/WW010003/WW010003-000596-7.4%20Statement%20of%20Community%20Consultation.pdf
7.5	APP-204	02	April 2023	Planning Statement		https://infrastructure.planninginspectorate.gov.uk/wp-content/ipc/uploads/projects/WW010003/WW010003-
7.5	APP-204	02	April 2025	Planning Statement		000597-7.5%20Planning%20Statement.pdf
					The document has been updated to correct inconsistent language in terms of how the project	
7.5		03	September 2023	Planning Statement	is described, funding narrative updated for consistency with the Funding Statement, removal of	f
					words from para. 3.6.8, para. 6.1.7 updated to include all harms.	
7.5		03	September 2023	Planning Statement (tracked)	Tracked changes against original submission version dated April 2023	
<del>7.5.1</del>	APP-205	<del>01</del>	April 2023	NPSWW Accordance Table		https://infrastructure.planninginspectorate.gov.uk/wp-content/ipc/uploads/projects/WW010003/WW010003-000598-7.5.1%20Planning%20Statement%20NPSWW%20Accordance%20Table.pdf
7.5.1		02	September 2023		Updated to address paragraphs 4.7.16, 4.7.17 and 4.7.18 (identified as para 4.6.18 in NPSWW)	
7.5.1		02	September 2023	NPSWW Accordance Table	which relate to landscape and visual impact mitigation	
7.5.1		02	September 2023	NPSWW Accordance Table (tracked)	Tracked changes against original submission version dated April 2023	
7.5.2	APP-206	01	April 2023	Strategic Carbon Assessment		https://infrastructure.planninginspectorate.gov.uk/wp-content/ipc/uploads/projects/WW010003/WW010003-000599-7.5.2%20Planning%20Statement%20Strategic%20Carbon%20Assessment.pdf
7.5.3	APP-207	01	April 2023	Green Belt Assessment		https://infrastructure.planninginspectorate.gov.uk/wp-content/ipc/uploads/projects/WW010003/WW010003-000600-7.5.3%20Planning%20Statement%20Green%20Belt%20Assessment.pdf
7.6	APP-208	02	April 2023	Design and Access Statement		https://infrastructure.planninginspectorate.gov.uk/wp-content/ipc/uploads/projects/WW010003/WW010003-000601-7.6%20Design%20and%20Access%20Statement.pdf
7.7		01	April 2023	Statement of Commonality - to be submitted at examination		
<del>7.8</del>	APP-209	<del>02</del>	April 2023	Community Liaison Plan		https://infrastructure.planninginspectorate.gov.uk/wp-content/ipc/uploads/projects/WW010003/WW010003-000602-7.8%20Community%20Liaison%20Plan.pdf
7.8		02	September 2023	Community Liaison Plan	Formatting updated throughout the document	
7.8		02	September 2023	Community Liaison Plan (tracked)	Tracked changes against original submission version dated April 2023	
7.9		01	April 2023	Draft S106 Obligation(Parking)		
7.10		01	April 2023	Commitments Register		
7.11	APP-210	01	April 2023	Initial Equalities Impact Assessment (EqIA)		https://infrastructure.planninginspectorate.gov.uk/wp-content/ipc/uploads/projects/WW010003/WW010003-000603-7.11%20Initial%20Equalities%20Impact%20Assessment%20(EqIA).pdf
7.12	APP-211	01	April 2023	EqIA		https://infrastructure.planninginspectorate.gov.uk/wp-content/ipc/uploads/projects/WW010003/WW010003-000604-7.12%20EqIA.pdf
7.13	APP-212	2	April 2023	Statutory Nuisance Statement		https://infrastructure.planninginspectorate.gov.uk/wp-content/ipc/uploads/projects/WW010003/WW010003- 000605-7.13%20Statutory%20Nuisance%20Statement.pdf
7.14		01	April 2023	Statements of Common Ground - to be submitted at examination		
7.15		01	September 2023	Applicant's legal submission on applicability of s104/105 PA 2008		
7.16		01	September 2023	Draft S106 Obligation (Anti-Social Behaviour)		



# Get in touch

# You can contact us by:



Emailing at info@cwwtpr.com



Calling our Freephone information line on **0808 196 1661** 



Writing to us at Freepost: CWWTPR



Visiting our website at www.cwwtpr.com

You can view all our DCO application documents and updates on the application on The Planning Inspectorate website:

https://infrastructure.planninginspectorate.gov.uk/projects/eastern/cambridge-waste-water-treatment-plant-relocation/

